The Haven Ministries

Recovery Kentucky/CDBG Program New Dawning Transitional Housing Project Environmental Review Record



Prepared by:

Kentuckiana Regional Planning and Development Agency (KIPDA)

May 2023



U.S. Department of Housing and Urban Development

451 Seventh Street, SW Washington, DC 20410 www.hud.gov

espanol.hud.gov

Environmental Assessment Determinations and Compliance Findings for HUD-assisted Projects 24 CFR Part 58

Project Information

Project Name: The Haven Ministries New Dawning House Recovery CDBG/RHP Project

Responsible Entity: Kentucky Department for Local Government (DLG)

Grant Recipient (if different than Responsible Entity): The Haven Ministries

State/Local Identifier: KY/Jefferson County, KY

Preparer: Dustin Duncan, KIPDA

Certifying Officer Name and Title: Dennis Keene, DLG Commissioner

Direct Comments to: Dustin Duncan, Kentuckiana Regional Planning & Development Agency

(KIPDA)

Phone: 502-714-5134

Email: dustin.duncan@kipda.org

Project Location: 2414 Montgomery Street, Louisville, KY 40212-1018

Description of the Proposed Project [24 CFR 50.12 & 58.32; 40 CFR 1508.25]:

The Haven Ministries (THM) New Dawning House recovery housing project will construct a 5-bedroom, 2-bathroom housing unit, named New Dawning House, to serve up to nine women (at capacity) who are in recovery from a substance use disorder until they obtain stable housing. The project will directly support low-income individuals in recovery as they work toward sobriety, stability and self-sufficiency regardless of religious background/affiliation.

The unit, **located in a HUD-designated Opportunity Zone**, will primarily serve the Portland neighborhood in Louisville's west end, which has a disproportionately high rate of substance use. Esther Lyon, THM's Chief Executive Officer, will oversee the unit; Dr. Lyon is a licensed anesthetist with 20 years of experience in medicine, recovery and mentorship who currently oversees housing and recovery services at THM's Women's Center in Portland.

THM owns the property, which currently consists of an empty lot. The property is located within a block of other services provided by The Haven Ministries, including The Haven Restoration Center

and the Cup of Joy coffee shop. This project is part of THM's long-term strategic plan to expand recovery services for individuals in Portland and beyond. **No individuals or families will be displaced** as a result of this project.

THM actively works to support individuals in recovery, having housed more than ten individuals since 2014. This project will increase the capacity of The Haven Ministries to serve more individuals experiencing substance use disorder in an area of high need, working to reduce drug overdose deaths and increase employment in a HUD-designated Opportunity Zone.

Statement of Purpose and Need for the Proposal:

The proposal will provide critical transitional housing for individuals in recovery, allowing them a safe space to become sober and work toward permanent housing and employment.

Existing Conditions and Trends:

The property is currently a vacant lot on a residential street in the Portland neighborhood. The project area has a high rate of substance abuse and individuals facing homelessness. In the absence of the project, limited recovery services will be available and the issues of substance abuse and homelessness will continue unabated.

Funding Information

Grant Number	HUD Program	Funding Amount	
22R-052	CDBG	\$328,030.00	

Estimated Total HUD Funded Amount: \$328,030.00

Estimated Total Project Cost (HUD and non-HUD funds) [24 CFR 58.32(d)]:

CDBG - \$328,030.00

The Haven Ministries - \$35,000.00

Total: \$363,030.00

Compliance with 24 CFR 50.4, 58.5, and 58.6 Laws and Authorities

Record below the compliance or conformance determinations for each statute, executive order, or regulation. Provide credible, traceable, and supportive source documentation for each authority. Where applicable, complete the necessary reviews or consultations and obtain or note applicable permits of approvals. Clearly note citations, dates/names/titles of contacts, and page references. Attach additional documentation as appropriate.

|--|

STATUTES, EXECUTIVE ORDERS, AND REGULATIONS LISTED AT 24 CFR 50.4 & 58.6

Airport Hazards	Yes No No	There are no nearby airports that will be	
24 CFR Part 51 Subpart D		impacted by the scope of this project. The attached map shows no nearby airports.	
Coastal Barrier Resources Coastal Barrier Resources Act, as amended by the Coastal Barrier Improvement Act of 1990 [16 USC 3501]	Yes No No	This project does not apply to the Coastal Barrier Resources Act. Attached map shows no coastal barrier resources.	
Flood Insurance Flood Disaster Protection Act of 1973 and National Flood Insurance Reform Act of 1994 [42 USC 4001-4128 and 42 USC 5154a]	Yes No 🛚	This project does not require flood insurance and is not in a flood plain. See Flood Plain Worksheet.	
STATUTES, EXECUTIVE OF & 58.5	RDERS, AND R	EGULATIONS LISTED AT 24 CFR 50.4	
Clean Air Clean Air Act, as amended, particularly section 176(c) & (d); 40 CFR Parts 6, 51, 93	Yes No No	Project is located in Jefferson County, which has a moderate non-attainment of the 8-Hour Ozone (2015) standard. However, project will not exceed <i>de minimis</i> or threshold emissions levels established by the Louisville Air Pollution Control District.	
Coastal Zone Management Coastal Zone Management Act, sections 307(c) & (d)	Yes No No	Attached map shows no coastal barrier resources.	
Contamination and Toxic Substances 24 CFR Part 50.3(i) & 58.5(i)(2)	Yes No No	No toxic substances or hazardous materials (or producers of such) were found on or in proximity to the project site.	
Endangered Species Endangered Species Act of 1973, particularly section 7; 50 CFR Part 402	Yes No No	Per the attached correspondence generated by the USFWS ECOS-IPaC system, the Kentucky Ecological Services Field Office agrees with KIPDA's finding of "may affect – not likely to adversely affect" the species potentially found in the area.	
Explosive and Flammable Hazards 24 CFR Part 51 Subpart C	Yes No	This site does not contain a hazardous facility that mainly stores, handles or processes flammable or combustible chemicals, and it is not within 1 mile of an aboveground storage tank that has liquid industrial fuels.	
Farmlands Protection	Yes No	The site is not located on farmlands.	

Farmland Protection Policy Act of 1981, particularly sections		
1504(b) and 1541; 7 CFR Part 658		
Floodplain Management	Yes No	The project is not within a floodplain – see
Executive Order 11988,		attached FEMA FIRM map.
particularly section 2(a); 24 CFR Part 55		
Historic Preservation	Yes No	The Kentucky State Historic Preservation
National Historic Preservation Act of 1966, particularly sections 106 and 110; 36 CFR Part 800		Office (SHPO) has approved this project. Please see attachment.
Noise Abatement and Control	Yes No [Decibel levels for this project are within the acceptable threshold, based on HUD
Noise Control Act of 1972, as amended by the Quiet Communities Act of 1978; 24 CFR Part 51 Subpart B		Day/Night Noise Level calculator and field test.
Sole Source Aquifers	Yes No [There are no aquifers in the area that will be
Safe Drinking Water Act of 1974,		affected by this project.
as amended, particularly section 1424(e); 40 CFR Part 149		
Wetlands Protection	Yes No [There are no wetlands in the project area.
Executive Order 11990, particularly sections 2 and 5		Please see the Fish and Wildlife Map.
Wild and Scenic Rivers		The National Park Service has no wild and
Wild and Scenic Rivers Act of 1968, particularly section 7(b) and (c)	Yes No 2	scenic rivers in the area or proximity to the project area.
ENVIRONMENTAL JUSTICE		
Environmental Justice Executive Order 12898	Yes No 2	There are deemed no adverse environmental justice issues or concerns.

Environmental Assessment Factors [24 CFR 58.40; Ref. 40 CFR 1508.8 & 1508.27] Recorded below is the qualitative and quantitative significance of the effects of the proposal on the character, features and resources of the project area. Each factor has been evaluated and documented, as appropriate and in proportion to its relevance to the proposed action. Verifiable source documentation has been provided and described in support of each determination, as appropriate. Credible, traceable, and supportive source documentation for each authority has been provided. Where applicable, the necessary reviews or consultations have been completed and applicable permits of approvals have been obtained or noted. Citations, dates/names/titles of contacts, and

page references are clear. Additional documentation is attached, as appropriate. All conditions, attenuation or mitigation measures have been clearly identified.

Impact Codes: Use an impact code from the following list to make the determination of impact for each factor.

- (1) Minor beneficial impact
- (2) No impact anticipated
- (3) Minor Adverse Impact May require mitigation
- (4) Significant or potentially significant impact requiring avoidance or modification which may require an Environmental Impact Statement

Environmental Assessment	Impact Code	Impact Evaluation
Factor		
LAND DEVELOPMENT		
Conformance with Plans /	1	Develop Louisville; Louisville Metro zoning
Compatible Land Use and		regulations; property will be 'filled in,'
Zoning / Scale and Urban		increasing attractiveness and value of street.
Design		_
Soil Suitability / Slope /	2	Develop Louisville
Erosion / Drainage / Storm		_
Water Runoff		
Hazards and Nuisances	2	Develop Louisville; HUD Day/Night Noise
including Site Safety and		Level tool
Noise		
Energy Consumption	2	Louisville Gas & Electric

Environmental Assessment	Impact Code	Impact Evaluation
Factor		
SOCIOECONOMIC		
Employment and Income	2	KIPDA
Patterns		
Demographic Character	2	KIPDA
Changes Displacement		

Environmental Assessment	Impact Code	Impact Evaluation
Factor		
COMMUNITY FACILITIES	AND SERVIC	ES
Educational and Cultural	2	KIPDA
Facilities		
Commercial Facilities	2	Louisville Forward
Health Care and Social	2	Louisville Metro Department of Public
Services		Health and Wellness
Solid Waste Disposal /	2	Louisville Metro Public Works
Recycling		
Waste Water / Sanitary	2	Metropolitan Sewer District (MSD)
Sewers		

Water Supply	2	Louisville Water Company (LWC)
Public Safety – Police, Fire	2	Louisville Metro Public Safety
and Emergency Medical		
Parks, Open Space and	2	Develop Louisville; Louisville Metro Parks
Recreation		and Recreation
Transportation and	2	KIPDA; Develop Louisville
Accessibility		_

Environmental Assessment	Impact Code	Impact Evaluation
Factor		
NATURAL FEATURES		
Unique Natural Features,	2	U.S. Department of the Interior Fish &
Water Resources		Wildlife Service
Vegetation, Wildlife	2	U.S. Department of the Interior Fish &
		Wildlife Service
Other Factors	2	N/A

Additional Studies Performed:

None

Field Inspection (Date and completed by):

April 18, 2023 – Dustin Duncan, KIPDA Grants Compliance Coordinator

List of Sources, Agencies and Persons Consulted [40 CFR 1508.9(b)]:

- 1. Develop Louisville
- 2. Louisville Metro Air Pollution Control District
- 3. Kentucky Department for Environmental Protection, Louanna Aldridge
- 4. Kentucky Department of Housing, Buildings and Construction, Don Newberry
- 5. Kentucky Department of Fish & Wildlife Resources, Doug Dawson
- 6. Louisville Gas & Electric
- 7. Metropolitan Sewer District (MSD)
- 8. Louisville Water Company (LWC)
- 9. Louisville Metro Public Health and Wellness
- 10. Louisville Metro Parks and Recreation
- 11. Louisville Forward
- 12. Kentucky Transportation Cabinet District 5, Brian Eaton
- 13. State Historic Preservation Officer, Craig Potts
- 14. U.S. Department of Interior, Virgil Lee Andrews
- 15. Cherokee Nation, Principal Chief Chuck Hoskin and THPO Elizabeth Toombs
- 16. Delaware Nation, President Deborah Dotson and THPO Erin Paden
- 17. Osage Nation, Dr. Andrea Hunter
- 18. Eastern Band of Cherokees, Principal Chief Richard Sneed & THPO Russell Townsend
- 19. Miami Tribe of Oklahoma, Chief Douglas Lankford and THPO Diane Hunter
- 20. Peoria Tribe of Indians of Oklahoma, Chief Craig Harper

List of Permits Obtained:

N/A

Public Outreach [24 CFR 50.23 & 58.43]:

All required public hearings and notices were completed.

Cumulative Impact Analysis [24 CFR 58.32]:

This residential construction project for Recovery housing will not have a significant impact on the quality of the human environment.

Alternatives [24 CFR 58.40€; 40 CFR 1508.9]:

The Haven Ministries explored additional property in the Portland neighborhood for Recovery housing services and determined that the vacant lot on 2414 Montgomery Street, owned by The Haven Ministries, is the best location due to its proximity to existing services and residential zoning.

No Action Alternative:

Without new construction, The Haven Ministries will not have space to provide Recovery housing services for individuals in the Portland neighborhood facing substance use disorder.

Summary of Findings and Conclusions:

No adverse effects.

Mitigation Measures and Conditions [40 CFR 1505.2(c)]

Summarize below all mitigation measures adopted by the Responsible Entity to reduce, avoid, or eliminate adverse environmental impacts and to avoid non-compliance or non-conformance with the above-listed authorities and factors. These measures/conditions must be incorporated into project contracts, development agreements, and other relevant documents. The staff responsible for implementing and monitoring mitigation measures should be clearly identified in the mitigation plan.

Law, Authority, or Factor	Mitigation Measure

Determination:

Finding of No Significant Impact [24 CFR 58.40(g)(i); 40 CFR 15 The project will not result in a significant impact on the quality of the h	_	nvironment.
☐ Finding of Significant Impact [24 CFR 58.40(g)(2); 40 CFR 1508 The project may significantly affect the quality of the human environm	_	
Preparer Signature: Dustin Duncan	_ Date:	05 23 23
Dustin Duncan, Grants Compliance Coordinator, KIPDA		
Responsible Entity Agency Official Signature:		
J' Leon	Date:_	05/23/2023

Dennis Keene, Commissioner, Kentucky Department for Local Government

This original, signed document and related supporting material must be retained on file by the Responsible Entity in an Environmental Review Record (ERR) for the activity/project (ref: 24 CFR Part 58.38) and in accordance with recordkeeping requirements for the HUD program(s).

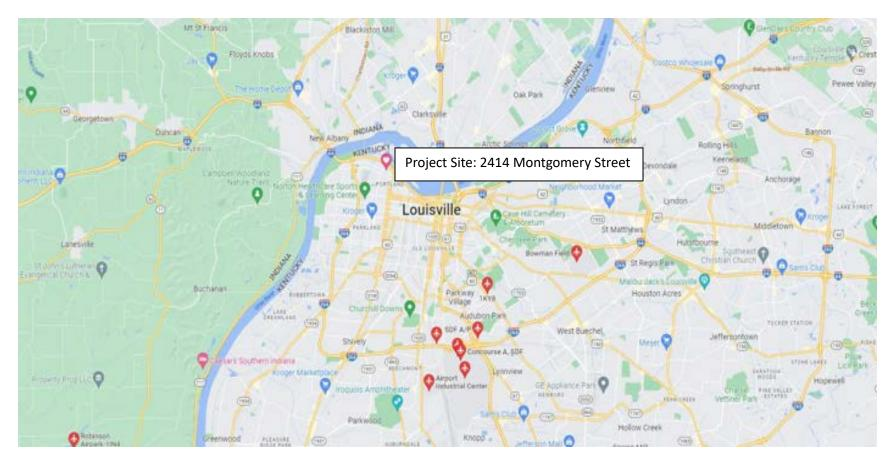
Airport Hazards (CEST and EA)

	General policy	Legislation	Regulation			
	It is HUD's policy to apply standards to		24 CFR Part 51 Subpart D			
	prevent incompatible development					
	around civil airports and military					
	airfields.					
	References					
	https://www.hudexchange.info/environmental-review/airport-hazards					
1. To ensure compatible land use development, you must determine your site's proximity to civil and military airports. Is your project within 15,000 feet of a military airport or 2,500 feet of a civilian airport?						

		/ - / /
	feet of a c	civilian airport?
	⊠No →	Based on the response, the review is in compliance with this section. Continue to the Worksheet Summary below. Provide a map showing that the site is not within the applicable distances to a military or civilian airport.
	□Yes →	Continue to Question 2.
2.		oject located within a Runway Potential Zone/Clear Zone (RPZ/CZ) or Accident Zone (APZ)?
	□Yes, pro	oject is in an APZ -> Continue to Question 3.
	□Yes, pro	oject is an RPZ/CZ → Project cannot proceed at this location.
	□No, pro	ject is not within an APZ or RPZ/CZ
		ed on the response, the review is in compliance with this section. Continue to the Worksheet mmary below. Provide a map showing that the site is not within either zone.
3.	Is the pro	ject in conformance with DOD guidelines for APZ?
	\square Yes, pro	pject is consistent with DOD guidelines without further action.
	Explain	how you determined that the project is consistent:
	1	

[→] Based on the response, the review is in compliance with this section. Continue to the Worksheet Summary below. Provide any documentation supporting this determination.

□No, the project cannot be brought into conf been approved. → Project cannot proceed at th	_
☐ Project is not consistent with DOD guidelines, both or HUD Approving Official. Explain approval process:	out it has been approved by Certifying Officer
If mitigation measures have been or will measures that must be implemented to mit timeline for implementation.	
→ Based on the response, the review is in compli Worksheet Summary below. Provide any docu	
Worksheet Summary	
 Compliance Determination Provide a clear description of your determination and based on, such as: Map panel numbers and dates Names of all consulted parties and relevant of the Names of plans or reports and relevant page 	onsultation dates
• Any additional requirements specific to your This project is farther than 15,000 feet of a civilian military airport. Please reference the attached map.	region
Are formal compliance steps or mitigation required ☐ Yes ☒ No	?



Source: Google Maps, 2023

Coastal Barrier Resources (CEST and EA)

General requirements	Legislation	Regulation		
HUD financial assistance may not be	Coastal Barrier Resources Act			
used for most activities in units of	(CBRA) of 1982, as amended			
the Coastal Barrier Resources	by the Coastal Barrier			
System (CBRS). See 16 USC 3504 for	Improvement Act of 1990 (16			
limitations on federal expenditures	USC 3501)			
affecting the CBRS.				
References				
https://www.hudexchange.info/environmental-review/coastal-barrier-resources				

Projects located in the following states must complete this form.

•			•		
Alabama	Georgia	Massachusetts	New Jersey	Puerto Rico	Virgin Islands
Connecticut	Louisiana	Michigan	New York	Rhode Island	Virginia
Delaware	Maine	Minnesota	North Carolina	South Carolina	Wisconsin
Florida	Maryland	Mississippi	Ohio	Texas	

1. Is the project located in a CBRS Unit?

- Based on the response, the review is in compliance with this section. Continue to the Worksheet Summary below. Provide a map showing that the site is not within a CBRS Unit.
- \square Yes \rightarrow Continue to Question 2.

<u>Federal assistance for most activities may not be used at this location. You must either choose an alternate site or cancel the project.</u> In very rare cases, federal monies can be spent within CBRS units for certain exempted activities (e.g., a nature trail), after consultation with the Fish and Wildlife Service (FWS) (see <u>16 USC 3505</u> for exceptions to limitations on expenditures).

2. Indicate your selected course of action.

- ☐ After consultation with the FWS the project was given approval to continue

 → Based on the response, the review is in compliance with this section. Continue to the
 - → Based on the response, the review is in compilance with this section. Continue to the Worksheet Summary below. Provide a map and documentation of a FWS approval.

 $\hfill\square$ Project was not given approval

<u>Project cannot proceed at this location.</u>

Worksheet Summary

Compliance Determination

Provide a clear description of your determination and a synopsis of the information that it was based on, such as:

- Map panel numbers and dates
- Names of all consulted parties and relevant consultation dates
- Names of plans or reports and relevant page numbers
- Any additional requirements specific to your region

The project site is not within a coastal area and is not subject to an environmental review for this component of the assessment. The project lies within the state of Kentucky, which is one of the states that is exempt from conducting a review on coastal barrier resources.

Are formal compliance steps or mitigation required?				
☐ Yes				
⊠ No				

Flood Insurance (CEST and EA)

General requirements	Legislation	Regulation		
Certain types of federal financial assistance may	Flood Disaster	24 CFR 50.4(b)(1)		
not be used in floodplains unless the community	Protection Act of	and 24 CFR		
participates in National Flood Insurance Program	1973 as amended	58.6(a) and (b);		
and flood insurance is both obtained and	(42 USC 4001-4128)	24 CFR 55.1(b).		
maintained.				
Reference				
https://www.hudexchange.info/environmental-review/flood-insurance				

1.	Does this project involve financial assistance for construction, rehabilitation, or acquisition
	of a mobile home, building, or insurable personal property?

□ No. This project does not require flood insurance or is excepted from flood insurance. → Continue to the Worksheet Summary.

 \boxtimes Yes \rightarrow Continue to Question 2.

2. Provide a FEMA/FIRM map showing the site.

The Federal Emergency Management Agency (FEMA) designates floodplains. The <u>FEMA Map Service Center</u> provides this information in the form of FEMA Flood Insurance Rate Maps (FIRMs). For projects in areas not mapped by FEMA, use the best available information to determine floodplain information. Include documentation, including a discussion of why this is the best available information for the site. Provide FEMA/FIRM floodplain zone designation, panel number, and date within your documentation.

Is the structure, part of the structure, or insurable property located in a FEMA-designated Special Flood Hazard Area?

 \boxtimes No \rightarrow Continue to the Worksheet Summary.

 \square Yes \rightarrow Continue to Question 3.

3. Is the community participating in the National Flood Insurance Program *or* has less than one year passed since FEMA notification of Special Flood Hazards?

⊔'	Yes, the community is participating in the National Flood Insurance Program.
	For loans, loan insurance or loan guarantees, flood insurance coverage must be continued
	for the term of the loan. For grants and other non-loan forms of financial assistance, flood
	insurance coverage must be continued for the life of the building irrespective of the
	transfer of ownership. The amount of coverage must equal the total project cost or the
	maximum coverage limit of the National Flood Insurance Program, whichever is less
	Provide a copy of the flood insurance policy declaration or a paid receipt for the current
	annual flood insurance premium and a copy of the application for flood insurance.

→ Continue to the Worksheet Summary.

 ☐ Yes, less than one year has passed since FEMA notification of Special Flood Hazards. If less than one year has passed since notification of Special Flood Hazards, no flood Insurance is required. → Continue to the Worksheet Summary.
□ No. The community is not participating, or its participation has been suspended. Federal assistance may not be used at this location. Cancel the project at this location.
Worksheet Summary
Compliance Determination Provide a clear description of your determination and a synopsis of the information that it was based on, such as: • Map panel numbers and dates • Names of all consulted parties and relevant consultation dates • Names of plans or reports and relevant page numbers • Any additional requirements specific to your region
The project site is located in an area of minimal flood hazard and does not require flood insurance.
21111C0024F 2/26/2021
Source: FEMA Map Services Center portal (2023) See attached map.

Are formal compliance steps or mitigation required?

☐ Yes☒ No

National Flood Hazard Layer FIRMette



Legend SEE FIS REPORT FOR DETAILED LEGEND AND INDEX MAP FOR FIRM PANEL LAYOUT Without Base Flood Elevation (BFE) With BFE or Depth Zone AE, AO, AH, VE, AR SPECIAL FLOOD **HAZARD AREAS** Regulatory Floodway 0.2% Annual Chance Flood Hazard, Areas of 1% annual chance flood with average depth less than one foot or with drainage areas of less than one square mile Zone X **Future Conditions 1% Annual** Chance Flood Hazard Zone X Area with Reduced Flood Risk due to Levee. See Notes. Zone X OTHER AREAS OF FLOOD HAZARD Area with Flood Risk due to Levee Zone D NO SCREEN Area of Minimal Flood Hazard Zone X Effective LOMRs OTHER AREAS Area of Undetermined Flood Hazard Zone D - - - Channel, Culvert, or Storm Sewer **GENERAL** STRUCTURES | LILLI Levee, Dike, or Floodwall 20.2 Cross Sections with 1% Annual Chance 17.5 Water Surface Elevation **Coastal Transect** Base Flood Elevation Line (BFE) Limit of Study Jurisdiction Boundary **Coastal Transect Baseline** OTHER **Profile Baseline FEATURES** Hydrographic Feature

No Digital Data Available
Unmapped

The pin displayed on the map is an approximate

point selected by the user and does not represent

Digital Data Available

an authoritative property location.

This map complies with FEMA's standards for the use of digital flood maps if it is not void as described below. The basemap shown complies with FEMA's basemap accuracy standards

MAP PANELS

The flood hazard information is derived directly from the authoritative NFHL web services provided by FEMA. This map was exported on 4/18/2023 at 9:45 AM and does not reflect changes or amendments subsequent to this date and time. The NFHL and effective information may change or become superseded by new data over time.

This map image is void if the one or more of the following map elements do not appear: basemap imagery, flood zone labels, legend, scale bar, map creation date, community identifiers, FIRM panel number, and FIRM effective date. Map images for unmapped and unmodernized areas cannot be used for regulatory purposes.



Air Quality (CEST and EA)

All Quality (CEST and EA)					
General Requirements	Legislation	Regulation			
The Clean Air Act is administered by the	Clean Air Act (42 USC	40 CFR Parts 6, 51			
U.S. Environmental Protection Agency	7401 et seq.) as	and 93			
(EPA), which sets national standards on	amended particularly				
ambient pollutants. In addition, the Clean	Section 176(c) and (d)				
Air Act is administered by States, which	(42 USC 7506(c) and (d))				
must develop State Implementation Plans					
(SIPs) to regulate their state air quality.					
Projects funded by HUD must					
demonstrate that they conform to the					
appropriate SIP.					
Reference					
https://www.hudexchange.info/environmental-review/air-quality					

Scope of Work

1.	Does your project include new construction or conversion of land use facilitating the development of public, commercial, or industrial facilities OR five or more dwelling units?		
	\square No		

Based on the response, the review is in compliance with this section. Continue to the Worksheet Summary below. Provide any documents used to make your determination.

Air Quality Attainment Status of Project's County or Air Quality Management District

2. Is your project's air quality management district or county in non-attainment or maintenance status for any criteria pollutants?

Follow the link below to determine compliance status of project county or air quality management district:

https://www3.epa.gov/airquality/greenbook/ancl.html

- □ No, project's county or air quality management district is in attainment status for all criteria pollutants
 - → Based on the response, the review is in compliance with this section. Continue to the Worksheet Summary below. Provide any documents used to make your determination.

☐ Yes, project's management district or county is in non-attainment or maintenance status for one or more criteria pollutants. Describe the findings: Jefferson County, Kentucky is in moderate non-attainment of the 8-Hour Ozone (2015) standard. Source: EPA Current Nonattainment Counties A11 **Pollutants** for Criteria (https://www3.epa.gov/airquality/greenbook/ancl.html) → Continue to Question 3. 3. Determine the estimated emissions levels of your project for each of those criteria pollutants that are in non-attainment or maintenance status on your project area. Will your project exceed any of the de minimis or threshold emissions levels of nonattainment and maintenance level pollutants or exceed the screening levels established by the state or air quality management district? No, the project will not exceed *de minimis* or threshold emissions levels or screening levels → Based on the response, the review is in compliance with this section. Continue to the Worksheet Summary below. Explain how you determined that the project would not exceed de minimis or threshold emissions. ☐ Yes, the project exceeds *de minimis* emissions levels or screening levels. → Continue to Question 4. Explain how you determined that the project would not exceed de minimis or threshold emissions in the Worksheet Summary.

4. For the project to be brought into compliance with this section, all adverse impacts must be mitigated. Explain in detail the exact measures that must be implemented to

mitigate for the impact or effect, including the timeline for implementation.

Worksheet Summary

Compliance Determination

Provide a clear description of your determination and a synopsis of the information that it was based on, such as:

- Map panel numbers and dates
- Names of all consulted parties and relevant consultation dates
- Names of plans or reports and relevant page numbers
- Any additional requirements specific to your region

Emission levels for the project will not exceed *de minimis* or threshold emissions levels of non-attainment pollutants or exceed screening levels established by the Louisville Metro Government Air Pollution Control District. No project activities are subject to direct air pollution regulations found at https://louisvilleky.gov/government/air-pollution-control-district/compliance-assistance-templates-and-forms.

Source: Louisville Metro Air Pollution Control District

Consultation Date: April 18, 2023

Are formal	compliance	steps or	mitigation	required?

 \square Yes

⊠ No

Coastal Zone Management Act (CEST and EA)

General requirements	Legislation	Regulation				
Federal assistance to applicant	Coastal Zone Management	15 CFR Part 930				
agencies for activities affecting	Act (16 USC 1451-1464),					
any coastal use or resource is	particularly section 307(c)					
granted only when such	and (d) (16 USC 1456(c) and					
activities are consistent with	(d))					
federally approved State						
Coastal Zone Management Act						
Plans.						
References						
https://www.onecpd.info/environmental-review/coastal-zone-management						

Projects located in the following states must complete this form.

Alabama	Florida	Louisiana	Mississippi	Ohio	Texas
Alaska	Georgia	Maine	New Hampshire	Oregon	Virgin Islands
American Samona	Guam	Maryland	New Jersey	Pennsylvania	Virginia
California	Hawaii	Massachusetts	New York	Puerto Rico	Washington
Connecticut	Illinois	Michigan	North Carolina	Rhode Island	Wisconsin
Delaware	Indiana	Minnesota	Northern Mariana Islands	South Carolina	

1.	Is the project located in, or does it affect, a Coastal Zone as defined in your state Coastal
	Management Plan?

\Box Yes \rightarrow Continue to Question 2	uestion 2.	Q	to	<i>Continue</i>	\rightarrow	es	JΥ	L
---	------------	---	----	-----------------	---------------	----	----	---

No → Based on the response, the review is in compliance with this section. Continue to the Worksheet Summary below. Provide a map showing that the site is not within a Coastal Zone.

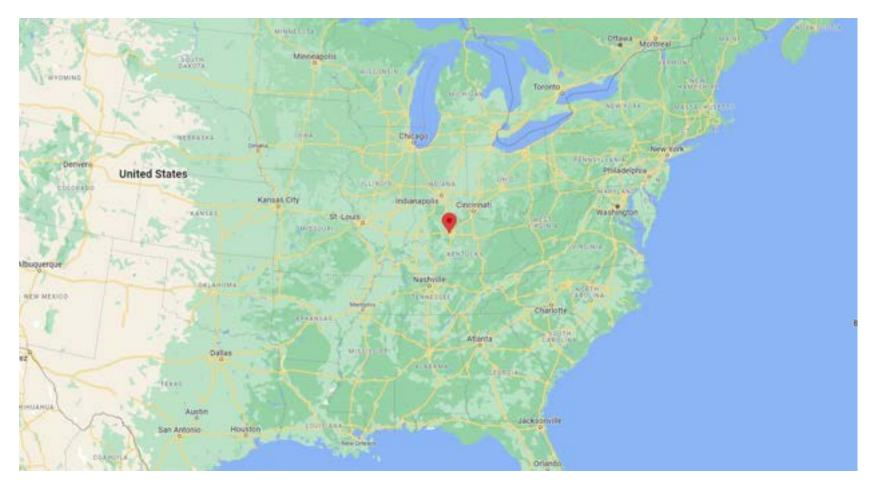
2. Does this project include activities that are subject to state review?

1 137	$\alpha \cdot \cdot \cdot$	$\alpha \cdot \cdot$
$\sqcup Yes \rightarrow$	Continue to (1110811011 3
	Commune to	Jucsiion J

3. Has this project been determined to be consistent with the State Coastal Management Program?

	→	Continue	to	Ų	uestion 4	7
--	----------	----------	----	---	-----------	---

section	without mitigation. → Based on the response, the review is in compliance with this n. Continue to the Worksheet Summary below. Provide documentation used to make determination.
□No, pr	oject must be canceled.
<u>P</u>	roject cannot proceed at this location.
-	in detail the proposed measures that must be implemented to mitigate for the or effect, including the timeline for implementation.
→	Continue to the Worksheet Summary below. Provide documentation of the consultation (including the State Coastal Management Program letter of consistency) and any other documentation used to make your determination.
Worksheet S	<u>Summary</u>
-	Determination ear description of your determination and a synopsis of the information that it was ch as:
•	panel numbers and dates
	es of all consulted parties and relevant consultation dates es of plans or reports and relevant page numbers
	additional requirements specific to your region
component	site is not within a coastal area and is not subject to an environmental review for this of the assessment. The project lies within the state of Kentucky, which is one of the s exempt from conducting a review on coastal zones.
Are formal o	



Source: Google Maps, 2023

Contamination and Toxic Substances (Single Family Properties)

General requirements	Legislation	Regulations		
It is HUD policy that all properties that are being		24 CFR 58.5(i)(2)		
proposed for use in HUD programs be free of		24 CFR 50.3(i)		
hazardous materials, contamination, toxic				
chemicals and gases, and radioactive				
substances, where a hazard could affect the				
health and safety of the occupants or conflict				
with the intended utilization of the property.				
Reference				
https://www.hudexchange.info/programs/environmental-review/site-contamination				

1. Evaluate the site for contamination. Were any on-site or nearby toxic, hazardous, or radioactive substances found that could affect the health and safety of project occupants or conflict with the intended use of the property?

Provide a map or other documentation of absence or presence of contamination¹ and explain evaluation of site contamination in the Worksheet below.

 \bowtie No

Explain:

No site contaminants were found. See attached photographs of project site.

Based on the response, the review is in compliance with this section. Continue to the Worksheet Summary below.

☐ Yes

Describe the findings, including any recognized environmental conditions (RECs), in Worksheet Summary below. Continue to Question 2.

Check here if an ASTM Phase I Environmental Site Assessment (ESA) report was utilized. [Note: HUD regulations does not require an ASTM Phase I ESA report for single family homes]

¹ Utilize EPA's Enviromapper and state/tribal databases to identify nearby dumps, junk yards, landfills, hazardous waste sites, and industrial sites, including EPA National Priorities List Sites (Superfund sites), CERCLA or state-equivalent sites, RCRA Corrective Action sites with release(s) or suspected release(s) requiring clean-up action and/or further investigation. Additional supporting documentation may include other inspections and reports.

	Project cannot proceed at this location.
	\square Yes, adverse environmental impacts can be eliminated through mitigation. Provide all mitigation requirements and documents. Continue to Question 3.
3.	Describe how compliance was achieved. Include any of the following that apply: State Voluntary Clean-up Program, a No Further Action letter, use of engineering controls ³ , or use of institutional controls ⁴ .

If a remediation plan or clean-up program was necessary, which standard does it follow?

☐ Risk-based corrective action (RBCA)

 \square Other

2. Mitigation

Continue to the Worksheet Summary.

[☐] Complete removal

² Mitigation requirements include all clean-up actions required by applicable federal, state, tribal, or local law. Additionally, provide, as applicable, the long-term operations and maintenance plan, Remedial Action Work Plan, and other equivalent documents.

³ Engineering controls are any physical mechanism used to contain or stabilize contamination or ensure the effectiveness of a remedial action. Engineering controls may include, without limitation, caps, covers, dikes, trenches, leachate collection systems, signs, fences, physical access controls, ground water monitoring systems and ground water containment systems including, without limitation, slurry walls and ground water pumping systems.

⁴ Institutional controls are mechanisms used to limit human activities at or near a contaminated site, or to ensure the effectiveness of the remedial action over time, when contaminants remain at a site at levels above the applicable remediation standard which would allow for unrestricted use of the property. Institutional controls may include structure, land, and natural resource use restrictions, well restriction areas, classification exception areas, deed notices, and declarations of environmental restrictions.

Worksheet Summary

Compliance Determination

Provide a clear description of your determination and a synopsis of the information that it was based on, such as:

- Map panel numbers and dates
- Names of all consulted parties and relevant consultation dates
- Names of plans or reports and relevant page numbers
- Any additional requirements specific to your region

No site contaminants were found. See attached photographs of project site. No mitigation measures are required.
Site visit: April 18, 2023
Are formal compliance steps or mitigation required?
☐ Yes
⊠ No

















Map of Hazardous Waste sites and Landfills near project area

Source: EPA Enviromapper (2023)

Endangered Species Act (CEST and EA)

General requirements	ESA Legislation	Regulations					
Section 7 of the Endangered Species Act (ESA)	The Endangered	50 CFR Part					
mandates that federal agencies ensure that	Species Act of 1973 (16	402					
actions that they authorize, fund, or carry out	U.S.C. 1531 et seq.);						
shall not jeopardize the continued existence of	particularly section 7						
federally listed plants and animals or result in	(16 USC 1536).						
the adverse modification or destruction of							
designated critical habitat. Where their actions							
may affect resources protected by the ESA,							
agencies must consult with the Fish and Wildlife							
Service and/or the National Marine Fisheries							
Service ("FWS" and "NMFS" or "the Services").							
References							
https://www.hudexchange.info/environmental-re	view/endangered-species						

S	ervice ("FWS" and "NMFS" or "the Services").	
	References	
<u>h</u>	ttps://www.hudexchange.info/environmental-review/endangered-species	
1.	Does the project involve any activities that have the potential to affect species or habita	ts?
	\square No, the project will have No Effect due to the nature of the activities involved in the project	ct.
	ightarrow Based on the response, the review is in compliance with this section. Continue to the Worksh	eet
	Summary below. Provide any documents used to make your determination.	
	☐ No, the project will have No Effect based on a letter of understanding, memorandum agreement, programmatic agreement, or checklist provided by local HUD office. Explain your determination:	of
	ightarrow Based on the response, the review is in compliance with this section. Continue to the Worksh	eet
	Summary below. Provide any documents used to make your determination.	
		/or
2.	Are federally listed species or designated critical habitats present in the action area? Obtain a list of protected species from the Services. This information is available on the FY Website or you may contact your local FWS and/or NMFS offices directly.	<u>ws</u>
	□ No, the project will have No Effect due to the absence of federally listed species a designated critical habitat. → Based on the response the review is in compliance with this section. Continue to the Worksh	

Summary below. Provide any documents used to make your determination. Documentation

may include letters from the Services, species lists from the Services' websites, surveys or other documents and analysis showing that there are no species in the action area.

 \boxtimes Yes, there are federally listed species or designated critical habitats present in the action area. \rightarrow Continue to Question 3.

3. What effects, if any, will your project have on federally listed species or designated critical habitat?

- ⊠No Effect: Based on the specifics of both the project and any federally listed species in the action area, you have determined that the project will have absolutely no effect on listed species or critical habitat.
 - → Based on the response, the review is in compliance with this section. Continue to the Worksheet Summary below. Provide any documents used to make your determination. Documentation should include a species list and explanation of your conclusion, and may require maps, photographs, and surveys as appropriate.
- ☐ May Affect, Not Likely to Adversely Affect: Any effects that the project may have on federally listed species or critical habitats would be beneficial, discountable, or insignificant.
 - → Continue to Question 4, Informal Consultation.
- ☐ Likely to Adversely Affect: The project may have negative effects on one or more listed species or critical habitat.
 - → Continue to Question 5, Formal Consultation.

4. Informal Consultation is required

Section 7 of ESA (16 USC. 1536) mandates consultation to resolve potential impacts to endangered and threatened species and critical habitats. If a HUD-assisted project may affect any federally listed endangered or threatened species or critical habitat, then compliance is required with Section 7. See 50 CFR Part 402 Subpart B Consultation Procedures.

Did the Service(s) concur with the finding that the project is Not Likely to Adversely Affect?

1		_	. ,						r· ı	•
I V AC	+na	\ nr	いいへへん	_	concurred	4 \A/I+I	n +	nn ·	トロハハ	Inc
1125.	1111	. 7 1	VILLE	`		ıvvı				ישוווי.

- → Based on the response, the review is in compliance with this section. Continue to Question 6 and provide the following:
 - (1) A biological evaluation or equivalent document
 - (2) Concurrence(s) from FWS and/or NMFS
 - (3) Any other documentation of informal consultation

Exception: If finding was made based on procedures provided by a letter of understanding, memorandum of agreement, programmatic agreement, or checklist provided by local HUD office, provide whatever documentation is mandated by that agreement.

	\square No, the Service(s) did not concur with the finding. \rightarrow Continue to Question 5.
5.	Formal consultation is required Section 7 of ESA (16 USC 1536) mandates consultation to resolve potential impacts to federally listed endangered and threatened species and critical habitats. If a HUD assisted project may affect any endangered or threatened species or critical habitat, then compliance is required with Section 7. See 50 CFR Part 402 Subpart B Consultation Procedures.
	 → Once consultation is complete, the review is in compliance with this section. Continue to Question 6 and provide the following: (1) A biological assessment, evaluation, or equivalent document (2) Biological opinion(s) issued by FWS and/or NMFS (3) Any other documentation of formal consultation
6.	For the project to be brought into compliance with this section, all adverse impacts must be mitigated. Explain in detail the proposed measures that will be implemented to mitigate for the impact or effect, including the timeline for implementation. Mitigation as follows will be implemented:
	□ No mitigation is necessary. Explain why mitigation will not be made here:

Worksheet Summary

Compliance Determination

Provide a clear description of your determination and a synopsis of the information that it was based on, such as:

- Map panel numbers and dates
- Names of all consulted parties and relevant consultation dates
- Names of plans or reports and relevant page numbers
- Any additional requirements specific to your region

Thirteen species considered endangered, threatened or candidates occur in the area, including the Gray Bat, Indiana Bat, northern Long-eared Bat, Whooping Crane, eight species of clams and the Monarch Butterfly. The USFWS ECOS-IPaC portal shows that no critical habitats for these species occur in the project area (see attached).

Through determination keys provided for the Indiana Bat, Northern Long-eared Bat, and Kentucky-identified species, prepared on April 25, 2023, determinations of "No Effect" were reached for all identified species in the project area.

Are formal compliance steps or mitigation required?					
☐ Yes					
⊠ No					



United States Department of the Interior



FISH AND WILDLIFE SERVICE

Kentucky Ecological Services Field Office J C Watts Federal Building, Room 265 330 West Broadway Frankfort, KY 40601-8670

Phone: (502) 695-0468 Fax: (502) 695-1024 Email Address: <u>kentuckyes@fws.gov</u>

In Reply Refer To: April 25, 2023

Project Code: 2023-0073787

Project Name: The Haven Ministries Recovery Housing Project

Subject: List of threatened and endangered species that may occur in your proposed project

location or may be affected by your proposed project

To Whom It May Concern:

The enclosed species list identifies threatened, endangered, proposed and candidate species, as well as proposed and final designated critical habitat, that may occur within the boundary of your proposed project and/or may be affected by your proposed project. The species list fulfills the requirements of the U.S. Fish and Wildlife Service (Service) under section 7(c) of the Endangered Species Act (Act) of 1973, as amended (16 U.S.C. 1531 *et seq.*).

New information based on updated surveys, changes in the abundance and distribution of species, changed habitat conditions, or other factors could change this list. Please feel free to contact us if you need more current information or assistance regarding the potential impacts to federally proposed, listed, and candidate species and federally designated and proposed critical habitat. Please note that under 50 CFR 402.12(e) of the regulations implementing section 7 of the Act, the accuracy of this species list should be verified after 90 days. This verification can be completed formally or informally as desired. The Service recommends that verification be completed by visiting the ECOS-IPaC website at regular intervals during project planning and implementation for updates to species lists and information. An updated list may be requested through the ECOS-IPaC system by completing the same process used to receive the enclosed list.

The purpose of the Act is to provide a means whereby threatened and endangered species and the ecosystems upon which they depend may be conserved. Under sections 7(a)(1) and 7(a)(2) of the Act and its implementing regulations (50 CFR 402 *et seq.*), Federal agencies are required to utilize their authorities to carry out programs for the conservation of threatened and endangered species and to determine whether projects may affect threatened and endangered species and/or designated critical habitat.

A Biological Assessment is required for construction projects (or other undertakings having similar physical impacts) that are major Federal actions significantly affecting the quality of the

human environment as defined in the National Environmental Policy Act (42 U.S.C. 4332(2) (c)). For projects other than major construction activities, the Service suggests that a biological evaluation similar to a Biological Assessment be prepared to determine whether the project may affect listed or proposed species and/or designated or proposed critical habitat. Recommended contents of a Biological Assessment are described at 50 CFR 402.12.

If a Federal agency determines, based on the Biological Assessment or biological evaluation, that listed species and/or designated critical habitat may be affected by the proposed project, the agency is required to consult with the Service pursuant to 50 CFR 402. In addition, the Service recommends that candidate species, proposed species and proposed critical habitat be addressed within the consultation. More information on the regulations and procedures for section 7 consultation, including the role of permit or license applicants, can be found in the "Endangered Species Consultation Handbook" at:

http://www.fws.gov/endangered/esa-library/pdf/TOC-GLOS.PDF

Migratory Birds: In addition to responsibilities to protect threatened and endangered species under the Endangered Species Act (ESA), there are additional responsibilities under the Migratory Bird Treaty Act (MBTA) and the Bald and Golden Eagle Protection Act (BGEPA) to protect native birds from project-related impacts. Any activity, intentional or unintentional, resulting in take of migratory birds, including eagles, is prohibited unless otherwise permitted by the U.S. Fish and Wildlife Service (50 C.F.R. Sec. 10.12 and 16 U.S.C. Sec. 668(a)). For more information regarding these Acts see https://www.fws.gov/birds/policies-and-regulations.php.

The MBTA has no provision for allowing take of migratory birds that may be unintentionally killed or injured by otherwise lawful activities. It is the responsibility of the project proponent to comply with these Acts by identifying potential impacts to migratory birds and eagles within applicable NEPA documents (when there is a federal nexus) or a Bird/Eagle Conservation Plan (when there is no federal nexus). Proponents should implement conservation measures to avoid or minimize the production of project-related stressors or minimize the exposure of birds and their resources to the project-related stressors. For more information on avian stressors and recommended conservation measures see https://www.fws.gov/birds/bird-enthusiasts/threats-to-birds.php.

In addition to MBTA and BGEPA, Executive Order 13186: *Responsibilities of Federal Agencies to Protect Migratory Birds*, obligates all Federal agencies that engage in or authorize activities that might affect migratory birds, to minimize those effects and encourage conservation measures that will improve bird populations. Executive Order 13186 provides for the protection of both migratory birds and migratory bird habitat. For information regarding the implementation of Executive Order 13186, please visit https://www.fws.gov/birds/policies-and-regulations/executive-orders/e0-13186.php.

We appreciate your concern for threatened and endangered species. The Service encourages Federal agencies to include conservation of threatened and endangered species into their project planning to further the purposes of the Act. Please include the Consultation Code in the header of this letter with any request for consultation or correspondence about your project that you submit to our office.

04/25/2023

A tto chm ont	(~)	١.
Attachment(S	١.

Official Species List

04/25/2023

OFFICIAL SPECIES LIST

This list is provided pursuant to Section 7 of the Endangered Species Act, and fulfills the requirement for Federal agencies to "request of the Secretary of the Interior information whether any species which is listed or proposed to be listed may be present in the area of a proposed action".

This species list is provided by:

Kentucky Ecological Services Field Office J C Watts Federal Building, Room 265 330 West Broadway Frankfort, KY 40601-8670 (502) 695-0468

PROJECT SUMMARY

Project Code: 2023-0073787

Project Name: The Haven Ministries Recovery Housing Project

Project Type: New Constr - Above Ground

Project Description: The project will construct a 5-bedroom housing unit at 2414 Montgomery

Street, Louisville, KY 40212, to be utilized for transitional housing for individuals facing substance use disorder. The project should commence

in fall 2023 and be completed by spring 2024.

Project Location:

The approximate location of the project can be viewed in Google Maps: https://www.google.com/maps/@38.271250300000005,-85.787428423135,14z



Counties: Jefferson County, Kentucky

ENDANGERED SPECIES ACT SPECIES

There is a total of 13 threatened, endangered, or candidate species on this species list.

Species on this list should be considered in an effects analysis for your project and could include species that exist in another geographic area. For example, certain fish may appear on the species list because a project could affect downstream species. Note that 2 of these species should be considered only under certain conditions.

IPaC does not display listed species or critical habitats under the sole jurisdiction of NOAA Fisheries¹, as USFWS does not have the authority to speak on behalf of NOAA and the Department of Commerce.

See the "Critical habitats" section below for those critical habitats that lie wholly or partially within your project area under this office's jurisdiction. Please contact the designated FWS office if you have questions.

NOAA Fisheries, also known as the National Marine Fisheries Service (NMFS), is an
office of the National Oceanic and Atmospheric Administration within the Department of
Commerce.

MAMMALS

NAME STATUS

Gray Bat *Myotis grisescens*

Endangered

No critical habitat has been designated for this species.

This species only needs to be considered under the following conditions:

• The project area includes potential gray bat habitat.

Species profile: https://ecos.fws.gov/ecp/species/6329

General project design guidelines:

https://ipac.ecosphere.fws.gov/project/OXLLNLNEKRB7NOB44WZ4T7JKUU/documents/generated/6422.pdf

Indiana Bat *Myotis sodalis*

Endangered

There is **final** critical habitat for this species. Your location does not overlap the critical habitat.

This species only needs to be considered under the following conditions:

• The project area includes 'potential' habitat. All activities in this location should consider possible effects to this species.

Species profile: https://ecos.fws.gov/ecp/species/5949

General project design guidelines:

https://ipac.ecosphere.fws.gov/project/OXLLNLNEKRB7NOB44WZ4T7JKUU/documents/generated/6422.pdf

Northern Long-eared Bat *Myotis septentrionalis*

Endangered

No critical habitat has been designated for this species. Species profile: https://ecos.fws.gov/ecp/species/9045

General project design guidelines:

https://ipac.ecosphere.fws.gov/project/OXLLNLNEKRB7NOB44WZ4T7JKUU/documents/generated/6422.pdf

BIRDS

NAME

Whooping Crane *Grus americana*Population: U.S.A. (AL, AR, CO, FL, GA, ID, IL, IN, IA, KY, LA, MI, MN, MS, MO, NC, NM, OH, SC, TN, UT, VA, WI, WV, western half of WY)

No critical habitat has been designated for this species.

Species profile: https://ecos.fws.gov/ecp/species/758

STATUS

Experimental

NonEssential

04/25/2023 5

CLAMS

NAME **STATUS** Clubshell Pleurobema clava Endangered Population: Wherever found; Except where listed as Experimental Populations No critical habitat has been designated for this species. Species profile: https://ecos.fws.gov/ecp/species/3789 General project design guidelines: https://ipac.ecosphere.fws.gov/project/OXLLNLNEKRB7NOB44WZ4T7JKUU/ documents/generated/5639.pdf Fanshell *Cyprogenia stegaria* Endangered No critical habitat has been designated for this species. Species profile: https://ecos.fws.gov/ecp/species/4822 General project design guidelines: https://ipac.ecosphere.fws.gov/project/OXLLNLNEKRB7NOB44WZ4T7JKUU/ documents/generated/5639.pdf Northern Riffleshell *Epioblasma rangiana* **Endangered** No critical habitat has been designated for this species. Species profile: https://ecos.fws.gov/ecp/species/527 General project design guidelines: https://ipac.ecosphere.fws.gov/project/OXLLNLNEKRB7NOB44WZ4T7JKUU/ documents/generated/5639.pdf Orangefoot Pimpleback (pearlymussel) *Plethobasus cooperianus* Endangered No critical habitat has been designated for this species. Species profile: https://ecos.fws.gov/ecp/species/1132 General project design guidelines: https://ipac.ecosphere.fws.gov/project/OXLLNLNEKRB7NOB44WZ4T7JKUU/ documents/generated/5639.pdf Pink Mucket (pearlymussel) *Lampsilis abrupta* Endangered No critical habitat has been designated for this species. Species profile: https://ecos.fws.gov/ecp/species/7829 General project design guidelines: https://ipac.ecosphere.fws.gov/project/OXLLNLNEKRB7NOB44WZ4T7JKUU/ documents/generated/5639.pdf Rabbitsfoot Quadrula cylindrica cylindrica Threatened There is **final** critical habitat for this species. Your location does not overlap the critical habitat. Species profile: https://ecos.fws.gov/ecp/species/5165 General project design guidelines: https://ipac.ecosphere.fws.gov/project/OXLLNLNEKRB7NOB44WZ4T7JKUU/ documents/generated/5639.pdf Ring Pink (mussel) *Obovaria retusa* Endangered No critical habitat has been designated for this species.

Species profile: https://ecos.fws.gov/ecp/species/4128

General project design guidelines:

https://ipac.ecosphere.fws.gov/project/OXLLNLNEKRB7NOB44WZ4T7JKUU/ documents/generated/5639.pdf

NAME STATUS

Rough Pigtoe Pleurobema plenum

Endangered

No critical habitat has been designated for this species. Species profile: https://ecos.fws.gov/ecp/species/6894

General project design guidelines:

https://ipac.ecosphere.fws.gov/project/OXLLNLNEKRB7NOB44WZ4T7JKUU/

documents/generated/5639.pdf

INSECTS

NAME

Monarch Butterfly Danaus plexippus

Candidate

No critical habitat has been designated for this species. Species profile: https://ecos.fws.gov/ecp/species/9743

CRITICAL HABITATS

THERE ARE NO CRITICAL HABITATS WITHIN YOUR PROJECT AREA UNDER THIS OFFICE'S JURISDICTION.

IPAC USER CONTACT INFORMATION

Agency: Kentuckiana Regional Planning and Development Agency

Name: Dustin Duncan

Address: 11520 Commonwealth Drive

City: Louisville

State: KY Zip: 40299

Email dustin.duncan@kipda.org

Phone: 5027145134

LEAD AGENCY CONTACT INFORMATION

Lead Agency: Department of Housing and Urban Development

Name: Mark Williams

Email: markp.williams@ky.gov



United States Department of the Interior



FISH AND WILDLIFE SERVICE

Kentucky Ecological Services Field Office J C Watts Federal Building, Room 265 330 West Broadway Frankfort, KY 40601-8670

Phone: (502) 695-0468 Fax: (502) 695-1024 Email Address: kentuckyes@fws.gov

In Reply Refer To: April 25, 2023

Project code: 2023-0073787

Project Name: The Haven Ministries Recovery Housing Project

Subject: Consistency letter for the project named 'The Haven Ministries Recovery Housing

Project' for specified threatened and endangered species that may occur in your proposed project location consistent with the Kentucky Determination Key (DKey)

Dear Dustin Duncan:

The U.S. Fish and Wildlife Service (Service) received on **April 25, 2023** your effect determination(s) for the 'The Haven Ministries Recovery Housing Project' (Action) using the Kentucky (DKey) within the Information for Planning and Consultation (IPaC) system. The Service developed this system in accordance with the Endangered Species Act of 1973 (ESA) (87 Stat.884, as amended; 16 U.S.C. 1531 et seq.).

Based on your answers and the assistance of the Service's Kentucky DKey, you made the following effect determination(s) for the proposed Action:

Species	Listing Status	Determination
Clubshell (<i>Pleurobema clava</i>)	Endangered	No effect
Fanshell (<i>Cyprogenia stegaria</i>)	Endangered	No effect
Gray Bat (Myotis grisescens)	Endangered	No effect
Northern Riffleshell (<i>Epioblasma rangiana</i>)	Endangered	No effect
Orangefoot Pimpleback (pearlymussel) (Plethobasus	Endangered	No effect
cooperianus)		
Pink Mucket (pearlymussel) (<i>Lampsilis abrupta</i>)	Endangered	No effect
Rabbitsfoot (Quadrula cylindrica cylindrica)	Threatened	No effect
Ring Pink (mussel) (Obovaria retusa)	Endangered	No effect
Rough Pigtoe (<i>Pleurobema plenum</i>)	Endangered	No effect

Consultation Status

No Effect Determinations: Species with No effect determinations are those for which you determined the proposed Action would have "no effect" on the species. There is no statutory requirement for the federal action agency to request concurrence with that determination; however, the federal action agency should document the supporting information for this determination in their files. This documentation would typically demonstrate a lack of suitable habitat within the action area, show that no impacts to suitable habitat would occur, or provide information that the species is not reasonably certain to occur in the action area even though suitable habitat is present.

Coordination with the Kentucky Ecological Services Office is complete. Thank you for considering Federally listed species during your project planning.

The Service recommends that your agency contact the Kentucky Ecological Services Field Office or re-evaluate the Action in IPaC if: 1) the scope, timing, duration, or location of the Action changes, 2) new information reveals the Action may affect listed species or designated critical habitat, or 3) a new species is listed or critical habitat designated. If any of the above conditions occurs, additional consultation with the Kentucky Ecological Services Field Office should take place before project changes are final or resources committed.

The following species and/or critical habitats may also occur in your project area and **are not** covered by this conclusion:

- Indiana Bat Myotis sodalis Endangered
- Monarch Butterfly Danaus plexippus Candidate
- Northern Long-eared Bat Myotis septentrionalis Endangered
- Whooping Crane *Grus americana* Experimental Population, Non-Essential

To address effects to other federally listed or proposed species and/or their designated critical habitat, you can request project-specific review by following the instructions in the "Next Steps" section of your species list letter, or you may use another determination key, if available.

Additional Coordination

To request additional technical assistance or consultation, please email your request to KentuckyES@fws.gov and include relevant site-specific information. The Kentucky Ecological Services Field Office will respond within 30 days of your submittal.

Action Description

You provided to IPaC the following name and description for the subject Action.

1. Name

The Haven Ministries Recovery Housing Project

2. Description

The following description was provided for the project 'The Haven Ministries Recovery Housing Project':

The project will construct a 5-bedroom housing unit at 2414 Montgomery Street, Louisville, KY 40212, to be utilized for transitional housing for individuals facing substance use disorder. The project should commence in fall 2023 and be completed by spring 2024.

The approximate location of the project can be viewed in Google Maps: https://www.google.com/maps/@38.271250300000005,-85.787428423135,14z



QUALIFICATION INTERVIEW

1. Will the proposed Action involve Federal funding, permitting, or authorization, or will it be carried out by a Federal Agency?

Yes

2. Are you the lead Federal Action Agency or designated non-federal representative requesting concurrence on behalf of the lead Federal Action Agency?

No

3. [Hidden Semantic] Does the action area intersect critical habitat?

Automatically answered

No

4. Will the proposed Action involve construction or operation of wind turbines?

No

5. Will the proposed Action involve blasting (other than a fireworks display)?

No

6. Will the proposed Action involve a new point source discharge from a facility other than a water treatment plant or storm water system?

No

- 7. Will the proposed Action involve the creation of a new water-borne contaminant source (e.g. leachate pond, pits containing chemicals that are not NSF/ANSI 60 compliant)?

 No
- 8. Will the proposed Action include the removal, replacement, repair and/or maintenance of an existing bridge or culvert?

No

9. Will the proposed Action involve perennial stream loss that would require an individual permit under 404 of the Clean Water Act?

No

10. Will the proposed Action involve discharge of sediment into a stream?

No

11. Does the Action Area contain any caves (including their associated sinkholes, fissures, or other karst features), rockshelters, underground quarries, or abandoned mine portals (including associated underground workings)?

No

12. [Hidden Semantic] Does the Action Area intersect the Kentucky AOI of the gray bat?

Automatically answered

Yes

13. Will the proposed Action involve drilling or boring?

No

14. Based on the responses you have provided, we believe that the proposed Action is consistent with the type of Actions programmatically evaluated by the Service's Kentucky Field Office under the standing analyses that support this determination key. These Actions typically conclude with "no effect" or "may affect - not likely to adversely affect" determinations for the gray bat.

What is your effect determination for the **gray bat**?

Note: IPaC will not provide a concurrence for "no effect" determinations, because there is no statutory requirement to request concurrence from the Service. IPaC will provide concurrence for "May affect – not likely to adversely affect" determinations. If you choose "May affect – likely to adversely affect" or "Unsure," additional coordination with the Service is recommended.

- "No effect"
- 15. Will the proposed Action involve a new point source discharge into a stream or change an existing point source discharge (e.g., outfalls; leachate ponds)?
- 16. Will the proposed Action include any activities that would alter stream flow, such as hydropower energy production, impoundments, intake structures, diversion structures, and/or turbines?

No

No

- 17. Will the proposed Action involve dredging or in-stream gravel mining? *No*
- 18. Will the proposed Action involve resource extraction (e.g., mining, oil/gas, logging), including exploration activities?

No

- 19. Will the proposed Action involve stream impacts (perennial or intermittent) that would require an individual permit under 404 of the Clean Water Act?

 No
- 20. Will the proposed Action involve activities that would contribute measureable nonpoint source pollution to streams (e.g., sediment, nutrients, etc.)? See the following EPA webpage for more examples of nonpoint source pollution and activities that can produce it: https://www.epa.gov/nps/basic-information-about-nonpoint-source-nps-pollution
 - No
 [Hidden Semantic] Does the action area include the 1/2-mile h
- 21. [Hidden Semantic] Does the action area include the 1/2-mile buffer of a stream or river in which any species covered under this key occurs or may occur?

Automatically answered

Yes

22. Will the proposed Action disturb the channel or bank of a perennial or intermittent stream? *No*

23. Will the proposed Action disturb the channel or bank of an ephemeral stream? *No*

24. Will the proposed Action involve vegetation removal within 200 feet of a perennial stream bank?

No

25. Will the proposed Action involve excavation or grading, including for the construction or improvement of an access road?

No

26. [Hidden Semantic] Does the project area intersect the AOI of the clubshell (*Pleurobema clava*)?

Automatically answered

Yes

27. Based on the responses you have provided, we believe that the proposed Action is consistent with the type of Actions programmatically evaluated by the Service's Kentucky Field Office under the standing analyses that support this determination key. These Actions typically conclude with "no effect" or "may affect - not likely to adversely affect" determinations for the clubshell.

What determination do you want to make for the **clubshell**:

Note: IPaC will not provide a concurrence for "no effect" determinations, because there is no statutory requirement to request concurrence from the Service. IPaC will provide concurrence for "May affect – not likely to adversely affect" determinations. If you choose "May affect – likely to adversely affect" or "Unsure," additional coordination with the Service is recommended.

- 1. "No effect"
- 28. [Hidden Semantic] Does the project area intersect the AOI of the fanshell (*Cyprogenia stegaria*)?

Automatically answered

Yes

29. Based on the responses you have provided, we believe that the proposed Action is consistent with the type of Actions programmatically evaluated by the Service's Kentucky Field Office under the standing analyses that support this determination key. These Actions typically conclude with "no effect" or "may affect - not likely to adversely affect" determinations for the fanshell.

What is your effect determination for the **fanshell**:

Note: IPaC will not provide a concurrence for "no effect" determinations, because there is no statutory requirement to request concurrence from the Service. IPaC will provide concurrence for "May affect – not likely to adversely affect" determinations. If you choose "May affect – likely to adversely affect" or "Unsure," additional coordination with the Service is recommended.

1. "No effect"

30. [Hidden Semantic] Does the project area intersect the AOI of the northern riffleshell (*Epioblasma torulosa rangiana*)?

Automatically answered

Yes

31. Based on the responses you have provided, we believe that the proposed Action is consistent with the type of Actions programmatically evaluated by the Service's Kentucky Field Office under the standing analyses that support this determination key. These Actions typically conclude with "no effect" or "may affect - not likely to adversely affect" determinations for the northern riffleshell.

What is your effect determination for the **northern riffleshell**:

Note: IPaC will not provide a concurrence for "no effect" determinations, because there is no statutory requirement to request concurrence from the Service. IPaC will provide concurrence for "May affect – not likely to adversely affect" determinations. If you choose "May affect – likely to adversely affect" or "Unsure," additional coordination with the Service is recommended.

- 1. "No effect"
- 32. [Hidden Semantic] Does the project area intersect the AOI of the orangefoot pimpleback (*Plethobascus cooperianus*)?

Automatically answered

Yes

33. Based on the responses you have provided, we believe that the proposed Action is consistent with the type of Actions programmatically evaluated by the Service's Kentucky Field Office under the standing analyses that support this determination key. These Actions typically conclude with "no effect" or "may affect - not likely to adversely affect" determinations for the orangefoot pimpleback.

What is your effect determination for the **orangefoot pimpleback**:

Note: IPaC will not provide a concurrence for "no effect" determinations, because there is no statutory requirement to request concurrence from the Service. IPaC will provide concurrence for "May affect – not likely to adversely affect" determinations. If you choose "May affect – likely to adversely affect" or "Unsure," additional coordination with the Service is recommended.

- 1. "No effect"
- 34. [Hidden Semantic] Does the project area intersect the AOI of the pink mucket (*Lampsilis abrupta*)?

Automatically answered

Yes

35. Based on the responses you have provided, we believe that the proposed Action is consistent with the type of Actions programmatically evaluated by the Service's Kentucky Field Office under the standing analyses that support this determination key. These Actions typically conclude with "no effect" or "may affect - not likely to adversely affect" determinations for the pink mucket.

What is your effect determination for the **pink mucket**:

Note: IPaC will not provide a concurrence for "no effect" determinations, because there is no statutory requirement to request concurrence from the Service. IPaC will provide concurrence for "May affect – not likely to adversely affect" determinations. If you choose "May affect – likely to adversely affect" or "Unsure," additional coordination with the Service is recommended.

- 1. "No effect"
- 36. [Hidden Semantic] Does the project area intersect the AOI of the rabbitsfoot (*Theliderma (= Quadrula) cylindrica*)?

Automatically answered Yes

37. Based on the responses you have provided, we believe that the proposed Action is consistent with the type of Actions programmatically evaluated by the Service's Kentucky Field Office under the standing analyses that support this determination key. These Actions typically conclude with "no effect" or "may affect - not likely to adversely affect" determinations for the rabbitsfoot.

What is your effect determination for the **rabbitsfoot**:

Note: IPaC will not provide a concurrence for "no effect" determinations, because there is no statutory requirement to request concurrence from the Service. IPaC will provide concurrence for "May affect – not likely to adversely affect" determinations. If you choose "May affect – likely to adversely affect" or "Unsure," additional coordination with the Service is recommended.

- 1. "No effect"
- 38. [Hidden Semantic] Does the project area intersect the AOI of the ring pink (*Obovaria retusa*)?

Automatically answered

Yes

39. Based on the responses you have provided, we believe that the proposed Action is consistent with the type of Actions programmatically evaluated by the Service's Kentucky Field Office under the standing analyses that support this determination key. These Actions typically conclude with "no effect" or "may affect - not likely to adversely affect" determinations for the ring pink.

What is your effect determination for the **ring pink**:

Note: IPaC will not provide a concurrence for "no effect" determinations, because there is no statutory requirement to request concurrence from the Service. IPaC will provide concurrence for "May affect – not likely to adversely affect" determinations. If you choose "May affect – likely to adversely affect" or "Unsure," additional coordination with the Service is recommended.

- 1. "No effect"
- 40. [Hidden Semantic] Does the project area intersect the AOI of the rough pigtoe (*Pleurobema plenum*)?

Automatically answered Yes

41. Based on the responses you have provided, we believe that the proposed Action is consistent with the type of Actions programmatically evaluated by the Service's Kentucky Field Office under the standing analyses that support this determination key. These Actions typically conclude with "no effect" or "may affect - not likely to adversely affect" determinations for the rough pigtoe.

What is your effect determination for the **rough pigtoe**:

Note: IPaC will not provide a concurrence for "no effect" determinations, because there is no statutory requirement to request concurrence from the Service. IPaC will provide concurrence for "May affect – not likely to adversely affect" determinations. If you choose "May affect – likely to adversely affect" or "Unsure," additional coordination with the Service is recommended.

"No effect"

IPAC USER CONTACT INFORMATION

Agency: Kentuckiana Regional Planning and Development Agency

Name: Dustin Duncan

Address: 11520 Commonwealth Drive

City: Louisville

State: KY Zip: 40299

Email dustin.duncan@kipda.org

Phone: 5027145134

LEAD AGENCY CONTACT INFORMATION

Lead Agency: Department of Housing and Urban Development

Name: Mark Williams

Email: markp.williams@ky.gov



United States Department of the Interior



FISH AND WILDLIFE SERVICE

Kentucky Ecological Services Field Office J C Watts Federal Building, Room 265 330 West Broadway Frankfort, KY 40601-8670

Phone: (502) 695-0468 Fax: (502) 695-1024 Email Address: <u>kentuckyes@fws.gov</u>

In Reply Refer To: April 25, 2023

Project code: 2023-0073787

Project Name: The Haven Ministries Recovery Housing Project

Federal Nexus: yes

Federal Action Agency (if applicable): Department of Housing and Urban Development

Subject: Record of project representative's no effect determination for 'The Haven Ministries

Recovery Housing Project'

Dear Dustin Duncan:

This letter records your determination using the Information for Planning and Consultation (IPaC) system provided to the U.S. Fish and Wildlife Service (Service) on April 25, 2023, for 'The Haven Ministries Recovery Housing Project' (here forward, Project). This project has been assigned Project Code 2023-0073787 and all future correspondence should clearly reference this number. **Please carefully review this letter.**

Ensuring Accurate Determinations When Using IPaC

The Service developed the IPaC system and associated species' determination keys in accordance with the Endangered Species Act of 1973 (ESA; 87 Stat. 884, as amended; 16 U.S.C. 1531 et seq.) and based on a standing analysis. All information submitted by the Project proponent into the IPaC must accurately represent the full scope and details of the Project. Failure to accurately represent or implement the Project as detailed in IPaC or the Northern Long-eared Bat Rangewide Determination Key (Dkey), invalidates this letter.

Determination for the Northern Long-Eared Bat

Based upon your IPaC submission and a standing analysis, your project has reached the determination of "No Effect" on the northern long-eared bat. To make a no effect determination, the full scope of the proposed project implementation (action) should not have any effects (either positive or negative), to a federally listed species or designated critical habitat. Effects of the action are all consequences to listed species or critical habitat that are caused by the proposed action, including the consequences of other activities that are caused by the proposed action. A

consequence is caused by the proposed action if it would not occur but for the proposed action and it is reasonably certain to occur. Effects of the action may occur later in time and may include consequences occurring outside the immediate area involved in the action. (See § 402.17).

Under Section 7 of the ESA, if a federal action agency makes a no effect determination, no consultation with the Service is required (ESA §7). If a proposed Federal action may affect a listed species or designated critical habitat, formal consultation is required except when the Service concurs, in writing, that a proposed action "is not likely to adversely affect" listed species or designated critical habitat [50 CFR §402.02, 50 CFR§402.13].

Other Species and Critical Habitat that May be Present in the Action Area

The IPaC-assisted determination for the northern long-eared bat does not apply to the following ESA-protected species and/or critical habitat that also may occur in your Action area:

- Clubshell *Pleurobema clava* Endangered
- Fanshell *Cyprogenia stegaria* Endangered
- Gray Bat Myotis grisescens Endangered
- Indiana Bat Myotis sodalis Endangered
- Monarch Butterfly Danaus plexippus Candidate
- Northern Riffleshell *Epioblasma rangiana* Endangered
- Orangefoot Pimpleback (pearlymussel) Plethobasus cooperianus Endangered
- Pink Mucket (pearlymussel) *Lampsilis abrupta* Endangered
- Rabbitsfoot *Quadrula cylindrica cylindrica* Threatened
- Ring Pink (mussel) *Obovaria retusa* Endangered
- Rough Pigtoe *Pleurobema plenum* Endangered
- Whooping Crane *Grus americana* Experimental Population, Non-Essential

You may coordinate with our Office to determine whether the Action may affect the animal species listed above and, if so, how they may be affected.

Next Steps

Based upon your IPaC submission, your project has reached the determination of "No Effect" on the northern long-eared bat. If there are no updates on listed species, no further consultation/ coordination for this project is required with respect to the northern long-eared bat. However, the Service recommends that project proponents re-evaluate the Project in IPaC if: 1) the scope, timing, duration, or location of the Project changes (includes any project changes or amendments); 2) new information reveals the Project may impact (positively or negatively) federally listed species or designated critical habitat; or 3) a new species is listed, or critical habitat designated. If any of the above conditions occurs, additional coordination with the Service should take place to ensure compliance with the Act.

If you have any questions regarding this letter or need further assistance, please contact the Kentucky Ecological Services Field Office and reference Project Code 2023-0073787 associated with this Project.

Action Description

You provided to IPaC the following name and description for the subject Action.

1. Name

The Haven Ministries Recovery Housing Project

2. Description

The following description was provided for the project 'The Haven Ministries Recovery Housing Project':

The project will construct a 5-bedroom housing unit at 2414 Montgomery Street, Louisville, KY 40212, to be utilized for transitional housing for individuals facing substance use disorder. The project should commence in fall 2023 and be completed by spring 2024.

The approximate location of the project can be viewed in Google Maps: https://www.google.com/maps/@38.271250300000005,-85.787428423135,14z



DETERMINATION KEY RESULT

Based on the information you provided, you have determined that the Proposed Action will have no effect on the Endangered northern long-eared bat (Myotis septentrionalis). Therefore, no consultation with the U.S. Fish and Wildlife Service pursuant to Section 7(a)(2) of the Endangered Species Act of 1973 (87 Stat. 884, as amended 16 U.S.C. 1531 *et seq*.) is required for those species.

QUALIFICATION INTERVIEW

1. Does the proposed project include, or is it reasonably certain to cause, intentional take of the northern long-eared bat or any other listed species?

Note: Intentional take is defined as take that is the intended result of a project. Intentional take could refer to research, direct species management, surveys, and/or studies that include intentional handling/encountering, harassment, collection, or capturing of any individual of a federally listed threatened, endangered or proposed species?

No

2. Do you have post-white nose syndrome occurrence data that indicates that northern long-eared bats (NLEB) are likely to be present in the action area?

Bat occurrence data may include identification of NLEBs in hibernacula, capture of NLEBs, tracking of NLEBs to roost trees, or confirmed acoustic detections. With this question, we are looking for data that, for some reason, may have not yet been made available to U.S. Fish and Wildlife Service.

No

3. Does any component of the action involve construction or operation of wind turbines?

Note: For federal actions, answer 'yes' if the construction or operation of wind power facilities is either (1) part of the federal action or (2) would not occur but for a federal agency action (federal permit, funding, etc.).

4. Is the proposed action authorized, permitted, licensed, funded, or being carried out by a Federal agency in whole or in part?

Yes

No

5. Is the Federal Highway Administration (FHWA), Federal Railroad Administration (FRA), or Federal Transit Administration (FTA) funding or authorizing the proposed action, in whole or in part?

No

6. Are you an employee of the federal action agency or have you been officially designated in writing by the agency as its designated non-federal representative for the purposes of Endangered Species Act Section 7 informal consultation per 50 CFR § 402.08?

Note: This key may be used for federal actions and for non-federal actions to facilitate section 7 consultation and to help determine whether an incidental take permit may be needed, respectively. This question is for information purposes only.

No

7. Is the lead federal action agency the Environmental Protection Agency (EPA) or Federal Communications Commission (FCC)? Is the Environmental Protection Agency (EPA) or Federal Communications Commission (FCC) funding or authorizing the proposed action, in whole or in part?

No

8. Have you determined that your proposed action will have no effect on the northern longeared bat? Remember to consider the <u>effects of any activities</u> that would not occur but for the proposed action.

If you think that the northern long-eared bat may be affected by your project or if you would like assistance in deciding, answer "No" below and continue through the key. If you have determined that the northern long-eared bat does not occur in your project's action area and/or that your project will have no effects whatsoever on the species despite the potential for it to occur in the action area, you may make a "no effect" determination for the northern long-eared bat.

Note: Federal agencies (or their designated non-federal representatives) must consult with USFWS on federal agency actions that may affect listed species [50 CFR 402.14(a)]. Consultation is not required for actions that will not affect listed species or critical habitat. Therefore, this determination key will not provide a consistency or verification letter for actions that will not affect listed species. If you believe that the northern long-eared bat may be affected by your project or if you would like assistance in deciding, please answer "No" and continue through the key. Remember that this key addresses only effects to the northern long-eared bat. Consultation with USFWS would be required if your action may affect another listed species or critical habitat. The definition of Effects of the Action can be found here: https://www.fws.gov/media/northern-long-eared-bat-assisted-determination-key-selected-definitions

Yes

PROJECT QUESTIONNAIRE

Will all project activities by completed by April 1, 2024? *Yes*

IPAC USER CONTACT INFORMATION

Agency: Kentuckiana Regional Planning and Development Agency

Name: Dustin Duncan

Address: 11520 Commonwealth Drive

City: Louisville

State: KY Zip: 40299

Email dustin.duncan@kipda.org

Phone: 5027145134

LEAD AGENCY CONTACT INFORMATION

Lead Agency: Department of Housing and Urban Development

Name: Mark Williams

Email: markp.williams@ky.gov

Explosive and Flammable Hazards (CEST and EA)

1		
General requirements	Legislation	Regulation
HUD-assisted projects must meet	N/A	24 CFR Part 51
Acceptable Separation Distance (ASD)		Subpart C
requirements to protect them from		
explosive and flammable hazards.		
Reference		
https://www.hudexchange.info/environmental-review/explosive-and-flammable-facilities		

ττρυ./	www.naacxchange.imo/environmental review/explosive and naminable facilities
ma	es the proposed HUD-assisted project include a hazardous facility (a facility that inly stores, handles or processes flammable or combustible chemicals such as bulk
tue	l storage facilities and refineries)?
	⊠ No
	→ Continue to Question 2.
	□ Yes
	Explain:
	→ Continue to Question 5.
	es this project include any of the following activities: development, construction abilitation that will increase residential densities, or conversion?
	→ Based on the response, the review is in compliance with this section. Continue to the Worksheet Summary below.
	⊠ Yes
	→ Continue to Question 3.
abo	 thin 1 mile of the project site, are there any current or planned stationary oveground storage containers: Of more than 100 gallon capacity, containing common liquid industrial fuels OR Of any capacity, containing hazardous liquids or gases that are not common liquid industrial fuels?
	⊠ No
	→ Based on the response, the review is in compliance with this section. Continue to the Worksheet Summary below. Provide all documents used to make your determination.
	□Ves

→ Continue to Question 4.

4. Is the Separation Distance from the project acceptable based on standards Regulation?		
	Please visit <u>HUD's website</u> for information on calculating Acceptable Separation Distance. Yes	
	→ Based on the response, the review is in compliance with this section. Continue to the Worksheet Summary below. Provide map(s) showing the location of the project site relative to any tanks and your separation distance calculations. If the map identifies more than one tank, please identify the tank you have chosen as the "assessed tank."	
	\square No	
	→ Provide map(s) showing the location of the project site relative to any tanks and your separation distance calculations. If the map identifies more than one tank, please identify the tank you have chosen as the "assessed tank." Continue to Question 6.	
5.	Is the hazardous facility located at an acceptable separation distance from residences and any other facility or area where people may congregate or be present? Please visit	

Worksheet Summary

Compliance Determination

Provide a clear description of your determination and a synopsis of the information that it was based on, such as:

- Map panel numbers and dates
- Names of all consulted parties and relevant consultation dates
- Names of plans or reports and relevant page numbers
- Any additional requirements specific to your region

This project does not contain and is not near explosive or flammable facilities. The project will build a residential unit on a lot previously filled by a residential unit; no zoning changes will occur.

Source: Louisville Metro Air Pollution Control District

Are formal compliance step	ps or mitigation required?
☐ Yes	
⊠ No	

Farmlands Protection (CEST and EA)

determination.

General requirements	Legislation	Regulation	
The Farmland Protection	Farmland Protection Policy	7 CFR Part 658	
Policy Act (FPPA) discourages	Act of 1981 (7 U.S.C. 4201		
federal activities that would	et seq.)		
convert farmland to			
nonagricultural purposes.			
Reference			
https://www.hudexchange.info/environmental-review/farmlands-protection			

 Does your project include any activities, including new construction, acquisition undeveloped land or conversion, that could convert agricultural land to a non-agriculture? ☐ Yes → Continue to Question 2. 				
	⊠No	Continue to Question 2.		
		Explain how you determined that agricultural land would not be converted:		
		The impact area of the project is less than an acre and does not contain farmland.		
		→ Based on the response, the review is in compliance with this section. Continue to the Worksheet Summary below. Provide any documentation supporting your		

2. Does "important farmland," including prime farmland, unique farmland, or farmland of statewide or local importance regulated under the Farmland Protection Policy Act, occur on the project site?

You may use the links below to determine important farmland occurs on the project site:

- Utilize USDA Natural Resources Conservation Service's (NRCS) Web Soil Survey <u>http://websoilsurvey.nrcs.usda.gov/app/HomePage.htm</u>
- Check with your city or county's planning department and ask them to document if the project is on land regulated by the FPPA (zoning important farmland as non-agricultural does not exempt it from FPPA requirements)
- Contact NRCS at the local USDA service center
 http://offices.sc.egov.usda.gov/locator/app?agency=nrcs or your NRCS state soil scientist http://soils.usda.gov/contact/state offices/ for assistance

⊠No →	Based on the response, the review is in compliance with this section. Continue to the Worksheet Summary below. Provide any documents used to make your determination.
□Yes →	Continue to Question 3.

- 3. Consider alternatives to completing the project on important farmland and means of avoiding impacts to important farmland.
 - Complete form AD-1006, "Farmland Conversion Impact Rating" http://www.nrcs.usda.gov/Internet/FSE DOCUMENTS/stelprdb1045394.pdf and contact the state soil scientist before sending it to the local NRCS District Conservationist.
 - (NOTE: for corridor type projects, use instead form **NRCS-CPA-106**, "Farmland Conversion Impact Rating for Corridor Type Projects: http://www.nrcs.usda.gov/Internet/FSE DOCUMENTS/stelprdb1045395.pdf.)
 - Work with NRCS to minimize the impact of the project on the protected farmland. When you have finished with your analysis, return a copy of form AD-1006 (or form NRCS-CPA-106 if applicable) to the USDA-NRCS State Soil Scientist or his/her designee informing them of your determination.

roject	t your conclusion: will proceed with mitigation.
_	n in detail the proposed measures that must be implemented to mitigate for the standard including the timeline for implementation.
mpac	t or effect, including the timeline for implementation.
→	Based on the response, the review is in compliance with this section. Continue to Worksheet Summary below. Provide form AD-1006 and all other documents used to myour determination.
niert	will proceed without mitigation.
-	n why mitigation will not be made here:
•	, 3

Worksheet Summary below. Provide form AD-1006 and all other documents used to make

your determination.

Worksheet Summary

Compliance Determination

Provide a clear description of your determination and a synopsis of the information that it was based on, such as:

- Map panel numbers and dates
- Names of all consulted parties and relevant consultation dates
- Names of plans or reports and relevant page numbers
- Any additional requirements specific to your region

The impact area of the project is less than an acre and does not contain farmland. The site is a residential lot in an urban area zoned for residential construction activities.

Source: Develop Louisville (Louisville Metro Government)

Consultation Date: April 18, 2023

Are formal compliance steps or	mitigation required?
--------------------------------	----------------------

☐ Yes

⊠ No

Floodplain Management (CEST and EA)

General Requirements	Legislation	Regulation	
Executive Order 11988,	Executive Order 11988	24 CFR 55	
Floodplain Management,			
requires Federal activities to			
avoid impacts to floodplains			
and to avoid direct and			
indirect support of floodplain			
development to the extent			
practicable.			
Reference			
https://www.hudexchange.info/environmental-review/floodplain-management			

1.	Does 24 CFR 55.12(c) exempt this project from compliance with HUD's floodplain management regulations in Part 55? Yes Provide the applicable citation at 24 CFR 55.12(c) here. If project is exempt under 55.12(c)(7) or (8), provide supporting documentation.
	Based on the response, the review is in compliance with this section. Continue to the Worksheet Summary below.
	⊠ No Continue to Question 2.
2.	Provide a FEMA/FIRM or ABFE map showing the site. The Federal Emergency Management Agency (FEMA) designates floodplains. The FEMA Map Service Center provides this information in the form of FEMA Flood Insurance Rate Maps (FIRMs) or Advisory Base Flood Elevations (ABFEs). For projects in areas not mapped by FEMA, use the best available information to determine floodplain information. Include documentation, including a discussion of why this is the best available information for the site.
	Does your project occur in a floodplain? ☑ No Based on the response, the review is in compliance with this section. Continue to the Worksheet Summary below.
	□ Yes
	Select the applicable floodplain using the FEMA map or the best available information: ☐ Floodway → Continue to Question 3, Floodways

	☐ Coastal High Hazard Area (V Zone) → Continue to Question 4, Coastal High Hazard Areas
	☐ 500-year floodplain (B Zone or shaded X Zone) à <i>Continue to Question 5,</i> 500-year Floodplains
	☐ 100-year floodplain (A Zone) → The 8-Step Process is required. Continue to Question 6, 8-Step Process
3.	<u>Floodways</u>
	Is this a functionally dependent use?
	☐ Yes
	The 8-Step Process is required. Work with your HUD FEO to determine a way to satisfactorily continue with this project. Provide a completed 8-Step Process, including the early public notice and the final notice. Continue to Question 6, 8-Step Process
	□ No
	Federal assistance may not be used at this location <i>unless a 55.12(c) exception applies</i> . You must either choose an alternate site or cancel the project at this location.
4.	Coastal High Hazard Area
	Is this a critical action?
	Yes
	Critical actions are prohibited in coastal high hazard areas. Federal assistance may not be used at this location. Unless the action is excepted at 24 CFR 55.12(c), you must either choose an alternate site or cancel the project.
	□ No
	Does this action include construction that is not a functionally dependent use,
	existing construction (including improvements), or reconstruction following
	destruction caused by a disaster?
	☐ Yes, there is new construction.
	New construction is prohibited in V Zones ((24 CFR 55.1(c)(3)).
	No, this action concerns only a functionally dependent use, existing construction(including improvements), or reconstruction following destruction caused by a disaster.
	This construction must have met FEMA elevation and construction
	standards for a coastal high hazard area or other standards applicable at the time of construction.
	Continue to Question 6. 8-Step Process

5. 500-year Floodplain Is this a critical action? \square No Based on the response, the review is in compliance with this section. Continue to the Worksheet Summary below. ☐ Yes Continue to Question 6, 8-Step Process 6. 8-Step Process. Does the 8-Step Process apply? Select one of the following options: ☐ 8-Step Process applies. Provide a completed 8-Step Process, including the early public notice and the final notice. Continue to Question 7, Mitigation \square 5-Step Process is applicable per 55.12(a)(1-3). Provide documentation of 5-Step Process. Select the applicable citation: \Box 55.12(a)(1) HUD actions involving the disposition of HUD-acquired multifamily housing projects or "bulk sales" of HUD-acquired one- to four-family properties in communities that are in the Regular Program of the National Flood Insurance Program (NFIP) and in good standing (i.e., not suspended from program eligibility or placed on probation under 44 CFR 59.24). ☐ 55.12(a)(2) HUD's actions under the National Housing Act (12 U.S.C. 1701) for the purchase or refinancing of existing multifamily housing projects, hospitals, nursing homes, assisted living facilities, board and care facilities, and intermediate care facilities, in communities that are in good standing under the NFIP. \Box 55.12(a)(3) HUD's or the recipient's actions under any HUD program involving the repair, rehabilitation, modernization, weatherization, or improvement of existing multifamily housing projects, hospitals, nursing homes, assisted living facilities, board and care facilities, intermediate care facilities, and one- to four-family properties, in communities that are in the Regular Program of the National Flood Insurance Program (NFIP) and are in good standing, provided that the number of units is not increased more than 20 percent, the action does not involve a conversion from nonresidential to residential land use, the action does not meet the thresholds for "substantial improvement" under § 55.2(b)(10), and the footprint of the structure and paved areas is not significantly increased. \Box 55.12(a)(4) HUD's (or the recipient's) actions under any HUD program involving the repair, rehabilitation, modernization, weatherization, or improvement of existing nonresidential buildings and structures, in communities that are in the Regular Program of the NFIP and are in good standing, provided that the action

does not meet the thresholds for "substantial improvement" under § 55.2(b)(10)

increased. Continue to Question 7, Mitigation □ 8-Step Process is inapplicable per 55.12(b)(1-4). Select the applicable citation: ☐ 55.12(b)(1) HUD's mortgage insurance actions and other financial assistance for the purchasing, mortgaging or refinancing of existing one- to four-family properties in communities that are in the Regular Program of the National Flood Insurance Program (NFIP) and in good standing (i.e., not suspended from program eligibility or placed on probation under 44 CFR 59.24), where the action is not a critical action and the property is not located in a floodway or coastal high hazard area. \Box 55.12(b)(2) Financial assistance for minor repairs or improvements on one- to four-family properties that do not meet the thresholds for "substantial improvement" under § 55.2(b)(10) \Box 55.12(b)(3) HUD actions involving the disposition of individual HUD-acquired, oneto four-family properties. ☐ 55.12(b)(4) HUD guarantees under the Loan Guarantee Recovery Fund Program (24 CFR part 573) of loans that refinance existing loans and mortgages, where any new construction or rehabilitation financed by the existing loan or mortgage has been completed prior to the filing of an application under the program, and the refinancing will not allow further construction or rehabilitation, nor result in any physical impacts or changes except for routine maintenance. ☐ 55.12(b)(5) The approval of financial assistance to lease an existing structure located within the floodplain, but only if— (i) The structure is located outside the floodway or Coastal High Hazard Area, and is in a community that is in the Regular Program of the NFIP and in good standing (i.e., not suspended from program eligibility or placed on probation under 44 CFR 59.24); (ii) The project is not a critical action; and (iii) The entire structure is or will be fully insured or insured to the maximum under the NFIP for at least the term of the lease. Based on the response, the review is in compliance with this section. Continue to the Worksheet Summary below. 7. Mitigation For the project to be brought into compliance with this section, all adverse impacts must be mitigated. Explain in detail the exact measures that must be implemented to

mitigate for the impact or effect, including the timeline for implementation.

and that the footprint of the structure and paved areas is not significantly

Which of the following mitigation/minimization measures have been identified for this
project in the 8-Step or 5-Step Process? Select all that apply.
☐ Permeable surfaces
☐ Natural landscape enhancements that maintain or restore natural hydrology
 Planting or restoring native plant species
☐ Bioswales
Evapotranspiration
☐ Stormwater capture and reuse
☐ Green or vegetative roofs with drainage provisions
 Natural Resources Conservation Service conservation easements or similar easements
☐ Floodproofing of structures
\square Elevating structures including freeboarding above the required base flood elevations
☐ Other
Based on the response, the review is in compliance with this section. Continue to the Worksheet Summary below. Worksheet Summary
Compliance Determination
Provide a clear description of your determination and a synopsis of the information that it was
based on, such as:
Map panel numbers and dates
 Names of all consulted parties and relevant consultation dates
 Names of plans or reports and relevant page numbers
 Any additional requirements specific to your region
The project site is located in an area of minimal flood hazard and does not require flood insurance: 21111C0024F (2/26/2021)
Source: FEMA Map Services Center portal (2023)
See attached map.
Are formal compliance steps or mitigation required?
☐ Yes
⊠ No

National Flood Hazard Layer FIRMette



Legend SEE FIS REPORT FOR DETAILED LEGEND AND INDEX MAP FOR FIRM PANEL LAYOUT Without Base Flood Elevation (BFE) With BFE or Depth Zone AE, AO, AH, VE, AR SPECIAL FLOOD **HAZARD AREAS** Regulatory Floodway 0.2% Annual Chance Flood Hazard, Areas of 1% annual chance flood with average depth less than one foot or with drainage areas of less than one square mile Zone X **Future Conditions 1% Annual** Chance Flood Hazard Zone X Area with Reduced Flood Risk due to Levee. See Notes. Zone X OTHER AREAS OF FLOOD HAZARD Area with Flood Risk due to Levee Zone D NO SCREEN Area of Minimal Flood Hazard Zone X Effective LOMRs OTHER AREAS Area of Undetermined Flood Hazard Zone D - - - Channel, Culvert, or Storm Sewer **GENERAL** STRUCTURES | LILLI Levee, Dike, or Floodwall 20.2 Cross Sections with 1% Annual Chance 17.5 Water Surface Elevation **Coastal Transect** Base Flood Elevation Line (BFE) Limit of Study Jurisdiction Boundary **Coastal Transect Baseline** OTHER **Profile Baseline FEATURES** Hydrographic Feature

No Digital Data Available
Unmapped

The pin displayed on the map is an approximate

point selected by the user and does not represent

Digital Data Available

an authoritative property location.

This map complies with FEMA's standards for the use of digital flood maps if it is not void as described below. The basemap shown complies with FEMA's basemap accuracy standards

MAP PANELS

The flood hazard information is derived directly from the authoritative NFHL web services provided by FEMA. This map was exported on 4/18/2023 at 9:45 AM and does not reflect changes or amendments subsequent to this date and time. The NFHL and effective information may change or become superseded by new data over time.

This map image is void if the one or more of the following map elements do not appear: basemap imagery, flood zone labels, legend, scale bar, map creation date, community identifiers, FIRM panel number, and FIRM effective date. Map images for unmapped and unmodernized areas cannot be used for regulatory purposes.



Historic Preservation (CEST and EA)

Illistoffe I reservation (CES)	unu En i	
General requirements	Legislation	Regulation
Regulations under Section 106 of	Section 106 of the	36 CFR 800 "Protection of
the National Historic	National Historic	<u>Historic Properties"</u>
Preservation Act (NHPA) require	Preservation Act	
a consultative process to identify	(16 U.S.C. 470f)	
historic properties, assess		
project impacts on them, and		
avoid, minimize, or mitigate		
adverse effects		
References		
https://www.hudexchange.info/environmental-review/historic-preservation		

Threshold

Is Section 106 review required for your project?

Ш	No, because the project consists solely of activities listed as exempt in a Programmatic
	Agreement (PA). (See the <u>PA Database</u> to find applicable PAs.)
	Either provide the PA itself or a link to it here. Mark the applicable exemptions or
	include the text here:
_	Continue to the Worksheet Summary.
_	Commune to the 11 ornances summany.
П	No, because the project consists solely of activities included in a No Potential to Cause
	•
	Effects memo or other determination [36 CFR 800.3(a)(1)].
	Either provide the memo itself or a link to it here. Explain and justify the other
	determination here:
	See SHPO letter

→ Continue to the Worksheet Summary.

 \boxtimes Yes, because the project includes activities with potential to cause effects (direct or indirect). \rightarrow *Continue to Step 1*.

The Section 106 Process

After determining the need to do a Section 106 review, initiate consultation with regulatory and other interested parties, identify and evaluate historic properties, assess effects of the project on properties listed on or eligible for the National Register of Historic Places, and resolve any adverse effects through project design modifications or mitigation. Note that consultation continues through all phases of the review.

- Step 1: Initiate consultation
- Step 2: Identify and evaluate historic properties
- Step 3: Assess effects of the project on historic properties
- Step 4: Resolve any adverse effects

Step 1 - Initiate Consultation

The following parties are entitled to participate in Section 106 reviews: Advisory Council on Historic Preservation; State Historic Preservation Officers (SHPOs); federally recognized Indian tribes/Tribal Historic Preservation Officers (THPOs); Native Hawaiian Organizations (NHOs); local governments; and project grantees. The general public and individuals and organizations with a demonstrated interest in a project may participate as consulting parties at the discretion of the RE or HUD official. Participation varies with the nature and scope of a project. Refer to HUD's website for guidance on consultation, including the required timeframes for response. Consultation should begin early to enable full consideration of preservation options.

Use the When To Consult With Tribes checklist within Notice CPD-12-006: Process for Tribal Consultation to determine if you should invite tribes to consult on a particular project. Use the Tribal Directory Assessment Tool (TDAT) to identify tribes that may have an interest in the area where the project is located. Note that consultants may not initiate consultation with Tribes.

Select all consulting parties below (check all that apply):

⊠State	Historic	Preservation	Officer	(SHPO))
--------	----------	--------------	---------	--------	---

- ☐ Advisory Council on Historic Preservation
- ⊠Indian Tribes, including Tribal Historic Preservation Officers (THPOs) or Native
- ☐ Hawaiian Organizations (NHOs)

List all tribes that were consulted here and their status of consultation:

Osage Nation – responded to scoping letter, no objection

Eastern Band of Cherokees – no response

Cherokee Nation – no response

Delaware Nation, Oklahoma – no response

Miami Tribe of Oklahoma – no response

Peoria Tribe of Indians of Oklahoma – no response

Other Consulting Parties

List all consulting parties that were consulted here and their status of consultation:

Describe the process of selecting consulting parties and initiating consultation here:

The Kentucky Heritage Council (Kentucky's SHPO) provides consultation for historic properties in the state. The six tribes consulted were identified by the US Department of Housing and Urban Development's Tribal Directory as having an interest in the property/area.

Provide all correspondence, notices, and notes (including comments and objections received) and continue to Step 2.

Step 2 - Identify and Evaluate Historic Properties

Define the Area of Potential Effect (APE), either by entering the address(es) or providing a map depicting the APE. Attach an additional page if necessary.

2414 Montgomery Street, Louisville, KY 40212 – one parcel

Gather information about known historic properties in the APE. Historic buildings, districts and archeological sites may have been identified in local, state, and national surveys and registers, local historic districts, municipal plans, town and county histories, and local history websites. If not already listed on the National Register of Historic Places, identified properties are then evaluated to see if they are eligible for the National Register.

Refer to HUD's website for guidance on identifying and evaluating historic properties.

In the space below, list historic properties identified and evaluated in the APE.

Every historic property that may be affected by the project should be listed. For each historic property or district, include the National Register status, whether the SHPO has concurred with the finding, and whether information on the site is sensitive. Attach an additional page if necessary.

	1 5
N/A	
10/14	

Provide the documentation (survey forms, Register nominations, concurrence(s) and/or objection(s), notes, and photos) that justify your National Register Status determination.

Was a survey of historic buildings and/or archeological sites done as part of the project?

If the APE contains previously unsurveyed buildings or structures over 50 years old, or there is a likely presence of previously unsurveyed archeological sites, a survey may be necessary. For Archeological surveys, refer to HP Fact Sheet #6, <u>Guidance on Archeological Investigations in HUD Projects</u>.

 \boxtimes Yes \rightarrow *Provide survey(s) and report(s) and continue to Step 3.* Additional notes:

A preliminary site check was performed by the Kentucky Heritage Council / SHPO on April 20, 2023.

 \square No \rightarrow Continue to Step 3.

Step 3 - Assess Effects of the Project on Historic Properties

Only properties that are listed on or eligible for the National Register of Historic Places receive further consideration under Section 106. Assess the effect(s) of the project by applying the

Criteria of Adverse Effect. (36 CFR 800.5)] Consider direct and indirect effects as applicable as per HUD guidance.

Choose one of the findings below - No Historic Properties Affected, No Adverse Effect, or Adverse Effect; and seek concurrence from consulting parties.

 No Historic Properties Affected Document reason for finding: No historic properties present. → Provide concurrence(s) or objection(s) and continue to the Worksheet Summary.
☐ Historic properties present, but project will have no effect upon them. → Provide concurrence(s) or objection(s) and continue to the Worksheet Summary.
If consulting parties concur or fail to respond to user's request for concurrence, project is in compliance with this section. No further review is required. If consulting parties object, refer to $(36 \text{ CFR } 800.4(d)(1))$ and consult further to try to resolve objection(s).
□ No Adverse Effect
Document reason for finding:
Does the No Adverse Effect finding contain conditions?
□ Yes
Check all that apply: (check all that apply) ☐ Avoidance
☐ Modification of project
☐ Other
Describe conditions here:
→ Monitor satisfactory implementation of conditions. Provide concurrence(s) or objection(s) and continue to the Worksheet Summary.
\square No \rightarrow Provide concurrence(s) or objection(s) and continue to the Worksheet Summary.

If consulting parties concur or fail to respond to user's request for concurrence, project is in compliance with this section. No further review is required. consulting parties object, refer to (36 CFR 800.5(c)(2)) and consult further to try to resolve objection(s).

	Adverse Effect Document reason for finding: Copy and paste applicable Criteria into text box with summary and justification. Criteria of Adverse Effect: 36 CFR 800.5
	Notify the Advisory Council on Historic Preservation of the Adverse Effect and provide the documentation outlined in 36 CFR 800.11(e). The Council has 15 days to decide whether to enter the consultation (Not required for projects covered by a Programmatic Agreement).
	→ Continue to Step 4.
Work wit	esolve Adverse Effects h consulting parties to try to avoid, minimize or mitigate adverse effects. Refer to HUD and 36 CFR 800.6 and 800.7.
	Adverse Effects resolved? Yes Describe the resolution of Adverse Effects, including consultation efforts and participation by the Advisory Council on Historic Preservation:
	For the project to be brought into compliance with this section, all adverse impacts must be mitigated. Explain in detail the exact measures that must be implemented to mitigate for the impact or effect, including the timeline for implementation.

→ Provide signed Memorandum of Agreement (MOA) or Standard Mitigation Measures Agreement (SMMA). Continue to the Worksheet Summary.
\square No
The project must be cancelled unless the "Head of Agency" approves it. Either provide approval from the "Head of Agency" or cancel the project at this location. Describe the failure to resolve Adverse Effects, including consultation efforts and participation by the Advisory Council on Historic Preservation and "Head of the
Agency": Explain in detail the exact conditions or measures that must be implemented to mitigate for the impact or effect, including the timeline for implementation.
→ Provide correspondence, comments, documentation of decision, and "Head of Agency" approval. Continue to the Worksheet Summary. Worksheet Summary
Compliance Determination Provide a clear description of your determination and a synopsis of the information that it was based on, such as:
Map panel numbers and dates
 Names of all consulted parties and relevant consultation dates
 Names of plans or reports and relevant page numbers Any additional requirements specific to your region
See SHPO letter of determination and response from THPOs with interest in the property. No comments were received from consulting parties.
Are formal compliance steps or mitigation required?
⊠ No

Kentucky Heritage Council

Site Identification Program 410 High Street, Frankfort, KY 40601

Confidential Information Not for Public Release

Please note that those resources for which National Register status is listed as 'undetermined' may include those that have been previously determined eligible for listing in the National Register of Historic Places as part of a consensus determination between the SHPO and a Federal agency, but for which the determination field has not yet been updated.

KHC Preliminary #: 94725304

Date of check: 4/20/2023

HISTORIC RESOURCES

There were no previously recorded historic resources within or adjacent to your project area.

Note: this information report does not constitute Section 106 consultation or "clearance" from the KHC/SHPO

KHC Code: ks



ANDY BESHEAR
GOVERNOR

TOURISM, ARTS AND HERITAGE CABINET KENTUCKY HERITAGE COUNCIL THE STATE HISTORIC PRESERVATION OFFICE

LINDY CASEBIER
SECRETARY

JACQUELINE COLEMAN
LT. GOVERNOR

410 HIGH STREET
FRANKFORT, KENTUCKY 40601
(502) 564-7005
www.heritage.kv.gov

CRAIG A. POTTS
EXECUTIVE DIRECTOR &
STATE HISTORIC PRESERVATION OFFICER

May 3, 2023

Dustin Duncan KIPDA 11520 Commonwealth Dr. Louisville, KY 40299

Re: The Haven Ministries New Dawning Recovery Housing Project, Louisville, Jefferson Co., KY

Dear Mr. Duncan:

Our review indicates that the proposed project will not impact any properties or sites that are listed in or eligible for the National Register of Historic Places. The proposed project should not require cultural resource survey. We would concur with a finding of *No Historic Properties Affected*.

In the unlikely event that human remains are found during construction for this project, work should cease immediately, and the county coroner and the Kentucky Heritage Council should be contacted. Should project plans change or there be any future concerns or questions regarding cultural resources in the vicinity of this project area, please do not hesitate to contact Nicole Konkol via email at nicole.konkol@ky.gov.

Sincerely,

Craig A. Potts,

Executive Director and

State Historic Preservation Officer

CP:nk KHC #230717







April 18, 2023

Chuck Hoskin, Principal Chief Cherokee Nation PO Box 948, Tahlequah, OK 74465

RE: CDBG Recovery Kentucky Housing Project, 2414 Montgomery Street, Louisville, KY 40212

Chief Hoskin:

The Haven Ministries is considering funding the project listed above with federal funds from the U.S. Department of Housing and Urban Development (HUD). Under HUD regulation 24 CFR 58.4, The Haven Ministries has assumed HUD's environmental review responsibilities for the project, including tribal consultation related to historic properties. KIPDA is assisting with this process.

Historic properties include archaeological sites, burial grounds, sacred landscapes or features, ceremonial areas, traditional cultural places and landscapes, plant and animal communities, and buildings and structures with significant tribal association.

The Haven Ministries and KIPDA will conduct a review of this project to comply with Section 106 of the National Historic Preservation Act and its implementing regulations 36 CFR Part 800. We invite you to serve as a consulting party in this review to help identify historic properties in the project area that may have religious and cultural significance to your tribe, and if such properties exist, to help assess how the project might affect them. If the project might have an adverse effect, we hope to discuss possible ways to avoid, minimize or mitigate potential adverse effects.

The project will construct a 5-bedroom, 2-bathroom housing unit that will serve as transitional recovery housing for individuals in the Portland neighborhood of Louisville suffering from substance use disorder. The Haven Ministries owns the parcel, which is currently vacant and zoned residential.

Enclosed is a map that shows the project area. No adverse effects have been recognized through Kentucky's state clearinghouse review process.

Phone: 502.266.6084

Fax: 502.266.5047

TDD: 800.648.6056







To meet project timeframes, please let us know of your interest in serving as a consulting party on this project within 30 days from receipt of this letter. If you have initial concerns with impacts of the project on religious or cultural properties, please note them in your response.

If you do wish to consult on this project, please include in your reply the name and contact information for the tribe's principal representative in the consultation. If you do not wish to consult, please inform us of this decision.

We value your assistance and look forward to consulting on this critical project.

With gratitude,

Dustin Duncan

Dustin Duncan, Grants Compliance Coordinator Kentuckiana Regional Planning and Development Agency (KIPDA) dustin.duncan@kipda.org 502-714-5134

cc: Elizabeth Toombs, THPO

Esther Lyon, Executive Director, The Haven Ministries





April 18, 2023

Deborah Dotson, President Delaware Nation PO Box 825, Anadarko, OK 73005

RE: CDBG Recovery Kentucky Housing Project, 2414 Montgomery Street, Louisville, KY 40212

President Dotson:

The Haven Ministries is considering funding the project listed above with federal funds from the U.S. Department of Housing and Urban Development (HUD). Under HUD regulation 24 CFR 58.4, The Haven Ministries has assumed HUD's environmental review responsibilities for the project, including tribal consultation related to historic properties. KIPDA is assisting with this process.

Historic properties include archaeological sites, burial grounds, sacred landscapes or features, ceremonial areas, traditional cultural places and landscapes, plant and animal communities, and buildings and structures with significant tribal association.

The Haven Ministries and KIPDA will conduct a review of this project to comply with Section 106 of the National Historic Preservation Act and its implementing regulations 36 CFR Part 800. We invite you to serve as a consulting party in this review to help identify historic properties in the project area that may have religious and cultural significance to your tribe, and if such properties exist, to help assess how the project might affect them. If the project might have an adverse effect, we hope to discuss possible ways to avoid, minimize or mitigate potential adverse effects.

The project will construct a 5-bedroom, 2-bathroom housing unit that will serve as transitional recovery housing for individuals in the Portland neighborhood of Louisville suffering from substance use disorder. The Haven Ministries owns the parcel, which is currently vacant and zoned residential.

Enclosed is a map that shows the project area. No adverse effects have been recognized through Kentucky's state clearinghouse review process.

Phone: 502.266.6084

Fax: 502.266.5047

TDD: 800.648.6056







To meet project timeframes, please let us know of your interest in serving as a consulting party on this project within 30 days from receipt of this letter. If you have initial concerns with impacts of the project on religious or cultural properties, please note them in your response.

If you do wish to consult on this project, please include in your reply the name and contact information for the tribe's principal representative in the consultation. If you do not wish to consult, please inform us of this decision.

We value your assistance and look forward to consulting on this critical project.

With gratitude,

Dustin Duncan

Dustin Duncan, Grants Compliance Coordinator Kentuckiana Regional Planning and Development Agency (KIPDA) dustin.duncan@kipda.org 502-714-5134

cc: Erin Paden, Director of Historic Preservation Esther Lyon, Executive Director, The Haven Ministries





April 18, 2023

Richard Sneed, Principal Chief Eastern Band of Cherokee Indians Qualla Boundary, PO Box 455, Cherokee, NC 28719

RE: CDBG Recovery Kentucky Housing Project, 2414 Montgomery Street, Louisville, KY 40212

Principal Chief Sneed:

The Haven Ministries is considering funding the project listed above with federal funds from the U.S. Department of Housing and Urban Development (HUD). Under HUD regulation 24 CFR 58.4, The Haven Ministries has assumed HUD's environmental review responsibilities for the project, including tribal consultation related to historic properties. KIPDA is assisting with this process.

Historic properties include archaeological sites, burial grounds, sacred landscapes or features, ceremonial areas, traditional cultural places and landscapes, plant and animal communities, and buildings and structures with significant tribal association.

The Haven Ministries and KIPDA will conduct a review of this project to comply with Section 106 of the National Historic Preservation Act and its implementing regulations 36 CFR Part 800. We invite you to serve as a consulting party in this review to help identify historic properties in the project area that may have religious and cultural significance to your tribe, and if such properties exist, to help assess how the project might affect them. If the project might have an adverse effect, we hope to discuss possible ways to avoid, minimize or mitigate potential adverse effects.

The project will construct a 5-bedroom, 2-bathroom housing unit that will serve as transitional recovery housing for individuals in the Portland neighborhood of Louisville suffering from substance use disorder. The Haven Ministries owns the parcel, which is currently vacant and zoned residential.

Enclosed is a map that shows the project area. No adverse effects have been recognized through Kentucky's state clearinghouse review process.

11520 Commonwealth Drive Louisville, KY 40299 www.kipda.org

Phone: 502.266.6084 Fax: 502.266.5047 TDD: 800.648.6056







To meet project timeframes, please let us know of your interest in serving as a consulting party on this project within 30 days from receipt of this letter. If you have initial concerns with impacts of the project on religious or cultural properties, please note them in your response.

If you do wish to consult on this project, please include in your reply the name and contact information for the tribe's principal representative in the consultation. If you do not wish to consult, please inform us of this decision.

We value your assistance and look forward to consulting on this critical project.

With gratitude,

Dustin Duncan

Dustin Duncan, Grants Compliance Coordinator Kentuckiana Regional Planning and Development Agency (KIPDA) dustin.duncan@kipda.org 502-714-5134

cc: Russell Townsend, Tribal Historic Preservation Officer Esther Lyon, Executive Director, The Haven Ministries





April 18, 2023

Douglas Lankford, Chief Miami Tribe of Oklahoma PO Box 1326, Miami, OK 74355

RE: CDBG Recovery Kentucky Housing Project, 2414 Montgomery Street, Louisville, KY 40212

Chief Lankford:

The Haven Ministries is considering funding the project listed above with federal funds from the U.S. Department of Housing and Urban Development (HUD). Under HUD regulation 24 CFR 58.4, The Haven Ministries has assumed HUD's environmental review responsibilities for the project, including tribal consultation related to historic properties. KIPDA is assisting with this process.

Historic properties include archaeological sites, burial grounds, sacred landscapes or features, ceremonial areas, traditional cultural places and landscapes, plant and animal communities, and buildings and structures with significant tribal association.

The Haven Ministries and KIPDA will conduct a review of this project to comply with Section 106 of the National Historic Preservation Act and its implementing regulations 36 CFR Part 800. We invite you to serve as a consulting party in this review to help identify historic properties in the project area that may have religious and cultural significance to your tribe, and if such properties exist, to help assess how the project might affect them. If the project might have an adverse effect, we hope to discuss possible ways to avoid, minimize or mitigate potential adverse effects.

The project will construct a 5-bedroom, 2-bathroom housing unit that will serve as transitional recovery housing for individuals in the Portland neighborhood of Louisville suffering from substance use disorder. The Haven Ministries owns the parcel, which is currently vacant and zoned residential.

Enclosed is a map that shows the project area. No adverse effects have been recognized through Kentucky's state clearinghouse review process.

Phone: 502.266.6084

Fax: 502.266.5047

TDD: 800.648.6056







To meet project timeframes, please let us know of your interest in serving as a consulting party on this project within 30 days from receipt of this letter. If you have initial concerns with impacts of the project on religious or cultural properties, please note them in your response.

If you do wish to consult on this project, please include in your reply the name and contact information for the tribe's principal representative in the consultation. If you do not wish to consult, please inform us of this decision.

We value your assistance and look forward to consulting on this critical project.

With gratitude,

Dustin Duncan

Dustin Duncan, Grants Compliance Coordinator Kentuckiana Regional Planning and Development Agency (KIPDA) dustin.duncan@kipda.org 502-714-5134

cc: Diane Hunter, Tribal Historic Preservation Officer Esther Lyon, Executive Director, The Haven Ministries





April 18, 2023

Andrea A. Hunter, Director and THPO
Osage Nation
627 Grandview Avenue, Pawhuska, OK 74056

RE: CDBG Recovery Kentucky Housing Project, 2414 Montgomery Street, Louisville, KY 40212

Director Hunter:

The Haven Ministries is considering funding the project listed above with federal funds from the U.S. Department of Housing and Urban Development (HUD). Under HUD regulation 24 CFR 58.4, The Haven Ministries has assumed HUD's environmental review responsibilities for the project, including tribal consultation related to historic properties. KIPDA is assisting with this process.

Historic properties include archaeological sites, burial grounds, sacred landscapes or features, ceremonial areas, traditional cultural places and landscapes, plant and animal communities, and buildings and structures with significant tribal association.

The Haven Ministries and KIPDA will conduct a review of this project to comply with Section 106 of the National Historic Preservation Act and its implementing regulations 36 CFR Part 800. We invite you to serve as a consulting party in this review to help identify historic properties in the project area that may have religious and cultural significance to your tribe, and if such properties exist, to help assess how the project might affect them. If the project might have an adverse effect, we hope to discuss possible ways to avoid, minimize or mitigate potential adverse effects.

The project will construct a 5-bedroom, 2-bathroom housing unit that will serve as transitional recovery housing for individuals in the Portland neighborhood of Louisville suffering from substance use disorder. The Haven Ministries owns the parcel, which is currently vacant and zoned residential.

Enclosed is a map that shows the project area. No adverse effects have been recognized through Kentucky's state clearinghouse review process.

Phone: 502.266.6084

Fax: 502.266.5047

TDD: 800.648.6056







To meet project timeframes, please let us know of your interest in serving as a consulting party on this project within 30 days from receipt of this letter. If you have initial concerns with impacts of the project on religious or cultural properties, please note them in your response.

If you do wish to consult on this project, please include in your reply the name and contact information for the tribe's principal representative in the consultation. If you do not wish to consult, please inform us of this decision.

We value your assistance and look forward to consulting on this critical project.

With gratitude,

Dustin Duncan

Dustin Duncan, Grants Compliance Coordinator Kentuckiana Regional Planning and Development Agency (KIPDA) dustin.duncan@kipda.org 502-714-5134

cc: Esther Lyon, Executive Director, The Haven Ministries





April 18, 2023

Craig Harper, Chief Peoria Tribe of Indians of Oklahoma PO Box 1527, Miami, OK 74355

RE: CDBG Recovery Kentucky Housing Project, 2414 Montgomery Street, Louisville, KY 40212

Chief Harper:

The Haven Ministries is considering funding the project listed above with federal funds from the U.S. Department of Housing and Urban Development (HUD). Under HUD regulation 24 CFR 58.4, The Haven Ministries has assumed HUD's environmental review responsibilities for the project, including tribal consultation related to historic properties. KIPDA is assisting with this process.

Historic properties include archaeological sites, burial grounds, sacred landscapes or features, ceremonial areas, traditional cultural places and landscapes, plant and animal communities, and buildings and structures with significant tribal association.

The Haven Ministries and KIPDA will conduct a review of this project to comply with Section 106 of the National Historic Preservation Act and its implementing regulations 36 CFR Part 800. We invite you to serve as a consulting party in this review to help identify historic properties in the project area that may have religious and cultural significance to your tribe, and if such properties exist, to help assess how the project might affect them. If the project might have an adverse effect, we hope to discuss possible ways to avoid, minimize or mitigate potential adverse effects.

The project will construct a 5-bedroom, 2-bathroom housing unit that will serve as transitional recovery housing for individuals in the Portland neighborhood of Louisville suffering from substance use disorder. The Haven Ministries owns the parcel, which is currently vacant and zoned residential.

Enclosed is a map that shows the project area. No adverse effects have been recognized through Kentucky's state clearinghouse review process.

Phone: 502.266.6084

Fax: 502.266.5047

TDD: 800.648.6056







To meet project timeframes, please let us know of your interest in serving as a consulting party on this project within 30 days from receipt of this letter. If you have initial concerns with impacts of the project on religious or cultural properties, please note them in your response.

If you do wish to consult on this project, please include in your reply the name and contact information for the tribe's principal representative in the consultation. If you do not wish to consult, please inform us of this decision.

We value your assistance and look forward to consulting on this critical project.

With gratitude,

Dustin Duncan

Dustin Duncan, Grants Compliance Coordinator Kentuckiana Regional Planning and Development Agency (KIPDA) dustin.duncan@kipda.org 502-714-5134

cc: Esther Lyon, Executive Director, The Haven Ministries



Miami Tribe of Oklahoma

3410 P St. NW, Miami, OK 74354 ◆ P.O. Box 1326, Miami, OK 74355 Ph: (918) 541-1300 ◆ Fax: (918) 542-7260 www.miamination.com



Via email: Dustin.Duncan@kipda.org

April 26, 2023

Dustin Duncan, Grants Compliance Coordinator Kentuckiana Regional Planning & Development Agency 11520 Commonwealth Drive Louisville, KY 40299

Re: Recovery Housing Project, Jefferson County, Kentucky – Comments of the Miami Tribe of Oklahoma

Dear Mr. Duncan:

Aya, kweehsitoolaani— I show you respect. The Miami Tribe of Oklahoma, a federally recognized Indian tribe with a Constitution ratified in 1939 under the Oklahoma Indian Welfare Act of 1936, respectfully submits the following comments regarding Recovery Housing Project in Jefferson County, Kentucky.

The Miami Tribe offers no objection to the above-referenced project at this time, as we are not currently aware of existing documentation directly linking a specific Miami cultural or historic site to the project site. However, given the Miami Tribe's deep and enduring relationship to its historic lands and cultural property within present-day Kentucky, if any human remains or Native American cultural items falling under the Native American Graves Protection and Repatriation Act (NAGPRA) or archaeological evidence is discovered during any phase of this project, the Miami Tribe requests immediate consultation with the entity of jurisdiction for the location of discovery. In such a case, please contact me at 918-541-8966 or by email at THPO@miamination.com to initiate consultation.

The Miami Tribe accepts the invitation to serve as a consulting party to the proposed project. In my capacity as Tribal Historic Preservation Officer I am the point of contact for consultation.

Respectfully,

Diano Stunter

Diane Hunter

Tribal Historic Preservation Officer

Noise (EA Level Reviews)

General requirements	Legislation	Regulation
HUD's noise regulations protect	Noise Control Act of 1972	Title 24 CFR 51
residential properties from		Subpart B
excessive noise exposure. HUD	General Services Administration	
encourages mitigation as	Federal Management Circular	
appropriate.	75-2: "Compatible Land Uses at	
	Federal Airfields"	
References		
https://www.hudexchange.info/programs/environmental-review/noise-abatement-and-		
control		

1. What activities does your project involve? Check all that apply:

⊠ New construction for residential use

NOTE: HUD assistance to new construction projects is generally prohibited if they are located in an Unacceptable zone, and HUD discourages assistance for new construction projects in Normally Unacceptable zones. See 24 CFR 51.101(a)(3) for further details.

→ Continue to Question 2.
Rehabilitation of an existing residential property NOTE: For major or substantial rehabilitation in Normally Unacceptable zones, HUD encourages mitigation to reduce levels to acceptable compliance standards. For major rehabilitation in Unacceptable zones, HUD strongly encourages mitigation to reduce levels to acceptable compliance standards. See 24 CFR 51 Subpart B for further details. > Continue to Question 2.
A research demonstration project which does not result in new construction of reconstruction, interstate, land sales registration, or any timely emergency assistance under disaster assistance provisions or appropriations which are provided to save lives, protect property, protect public health and safety, remove debris and wreckage, or assistance that has the effect of restoring facilities substantially as they existed prior to the disaster Based on the response, the review is in compliance with this section. Continue to the Worksheet Summary below.
☐ None of the above → Based on the response, the review is in compliance with this section. Continue to the Worksheet Summary below.

2.	Complete the Preliminary Screening to identify potential noise generators in the vicinity (1000' from a major road, 3000' from a railroad, or 15 miles from an airport).
	Indicate the findings of the Preliminary Screening below: ☐ There are no noise generators found within the threshold distances above. → Based on the response, the review is in compliance with this section. Continue to the Worksheet Summary below. Provide a map showing the location of the project relative to any noise generators.
	Noise generators were found within the threshold distances.
	→ Continue to Question 3.
3.	Complete the Noise Assessment Guidelines to quantify the noise exposure. Indicate the findings of the Noise Assessment below:
	⊠ Acceptable: (65 decibels or less; the ceiling may be shifted to 70 decibels in circumstances described in §24 CFR 51.105(a))
	Indicate noise level here: 60 decibels
	→ Based on the response, the review is in compliance with this section. Continue to the Worksheet Summary below. Provide noise analysis, including noise level and data used to complete the analysis.
	□ Normally Unacceptable: (Above 65 decibels but not exceeding 75 decibels; the floor may be shifted to 70 decibels in circumstances described in 24 CFR 51.105(a))
	Indicate noise level here:
	If project is rehabilitation: → Continue to Question 4. Provide noise analysis, including noise level and data used to complete the analysis.
	If project is new construction: Is the project in a largely undeveloped area ⁵ ? □ No → Continue to Question 4. Provide noise analysis, including noise level and data used to complete the analysis, and any other relevant information.
	☐ Yes

⁵ A largely undeveloped area means the area within 2 miles of the project site is less than 50 percent developed with urban uses or does not have water and sewer capacity to serve the project.

	review.
	☐ Unacceptable: (Above 75 decibels)
	Indicate noise level here:
	If project is rehabilitation: HUD strongly encourages conversion of noise-exposed sites to land uses compatible with high noise levels. Consider converting this property to a non-residential use compatible with high noise levels. → Continue to Question 4. Provide noise analysis, including noise level and data used to complete the analysis, and any other relevant information.
	If project is new construction: Your project requires completion of an Environmental Impact Statement (EIS) pursuant to 51.104(b)(1)(i). You may either complete an EIS or provide a waiver signed by the appropriate authority. Indicate your choice:
	☐ Convert to an EIS → Provide noise analysis, including noise level and data used to complete the analysis. Continue to Question 4.
	☐ Provide waiver → Provide an Environmental Impact Statement waiver from the Certifying Officer or the Assistant Secretary for Community Planning and Development per 24 CFR 51.104(b)(2) and noise analysis, including noise level and data used to complete the analysis. Continue to Question 4.
4.	HUD strongly encourages mitigation be used to eliminate adverse noise impacts. Explain in detail the exact measures that must be implemented to mitigate for the impact or effect, including the timeline for implementation. This information will be automatically included in the Mitigation summary for the environmental review.
	☐ Mitigation as follows will be implemented:

→Your project requires completion of an Environmental Impact Statement

(EIS) pursuant to 51.104(b)(1)(i). Elevate this review to an EIS-level

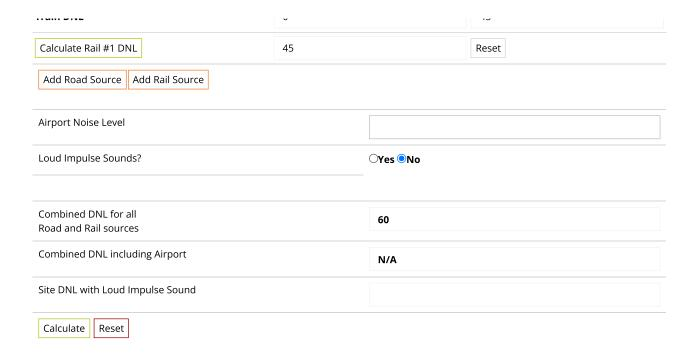
→ Provide drawings, specifications, and other materials as needed to describe the project's noise mitigation measures. Continue to the Worksheet Summary.
☐ No mitigation is necessary. Explain why mitigation will not be made here:
→ Continue to the Worksheet Summary.
Worksheet Summary
Compliance Determination Provide a clear description of your determination and a synopsis of the information that it was based on, such as: • Map panel numbers and dates • Names of all consulted parties and relevant consultation dates • Names of plans or reports and relevant page numbers • Any additional requirements specific to your region
Based on the HUD Day/Night Noise Level Calculator Electronic Assessment Tool and field measurements using a smartphone application, the noise level for the project site is 60 decibels. This is within the threshold for acceptable noise levels.
Calculations were based on the site's proximity to Interstate 64 and a Norfolk Southern railroad track. On-site decibel readings were taken on April 18 during afternoon rush hour on Interstate 64; readings support the findings of the Day/Night Noise Level Calculator (see readings attached).
Are formal compliance steps or mitigation required?
⊠ No







Record Date	0101 04/18/2023 Dustin Duncar					
Handa Nama	Dustin Duncar					7
User's Name						\Box
	Interstate 64					1
	Interstate 64					_
Road # 1 Name:						
Road #1						
Vehicle Type	Cars 🗹		Medium Trucks 🗸		Heavy Trucks 🗹	
Effective Distance	550		550		550	
Distance to Stop Sign						
Average Speed	55		55		50	
Average Daily Trips (ADT)	4509		2000		1000	
Night Fraction of ADT	15		15		15	
Road Gradient (%)					0	
Vehicle DNL	49		55		57	
Calculate Road #1 DNL	60		Reset			
Railroad #1 Track Identifier:		Norfolk Souther	'n			_
Rail # 1						
Train Type		Electric 🗆		Diesel 🗹		
Effective Distance				1500		
Average Train Speed				18		
Engines per Train				2		
Railway cars per Train				50		
Average Train Operations (ATO)				4		
Night Fraction of ATO				15		
Railway whistles or horns?		Υ	es: No:		Yes: ☐ No: ☑	
Bolted Tracks?		Y	'es: No:		Yes: ✓ No: □	
Train DNI		n		45		



Mitigation Options

If your site DNL is in Excess of 65 decibels, your options are:

- No Action Alternative: Cancel the project at this location
- Other Reasonable Alternatives: Choose an alternate site
- Mitigation
 - o Contact your Field or Regional Environmental Officer (/programs/environmental-review/hud-environmental-staff-contacts/)
 - Increase mitigation in the building walls (only effective if no outdoor, noise sensitive areas)
 - Reconfigure the site plan to increase the distance between the noise source and noise-sensitive uses
 - Incorporate natural or man-made barriers. See The Noise Guidebook (/resource/313/hud-noise-guidebook/)
 - Construct noise barrier. See the Barrier Performance Module (/programs/environmental-review/bpm-calculator/)

Tools and Guidance

Day/Night Noise Level Assessment Tool User Guide (/resource/3822/day-night-noise-level-assessment-tool-user-guide/)

Day/Night Noise Level Assessment Tool Flowcharts (/resource/3823/day-night-noise-level-assessment-tool-flowcharts/)

Sole Source Aquifers (CEST and EA)

General requirements	Legislation	Regulation
The Safe Drinking Water Act of 1974	Safe Drinking Water	40 CFR Part 149
protects drinking water systems	Act of 1974 (42 U.S.C.	
which are the sole or principal	201, 300f et seq., and	
drinking water source for an area and	21 U.S.C. 349)	
which, if contaminated, would create		
a significant hazard to public health.		
Reference		
https://www.hudexchange.info/environmental-review/sole-source-aquifers		

1. Is the project located on a sole source aquifer (SSA)⁶?

No → Based on the response, the review is in compliance with this section. Continue to the Worksheet Summary below. Provide documentation used to make your determination, such as a map of your project (or jurisdiction, if appropriate) in relation to the nearest SSA and its source area.

 \Box Yes \rightarrow Continue to Question 2.

2. Does your project consist solely of acquisition, leasing, or rehabilitation of an existing building(s)?

☐Yes → Based on the response, the review is in compliance with this section. Continue to the Worksheet Summary below.

 \square No \rightarrow Continue to Question 3.

3. Does your region have a memorandum of understanding (MOU) or other working agreement with EPA for HUD projects impacting a sole source aquifer?

Contact your Field or Regional Environmental Officer or visit the HUD webpage at the link above to determine if an MOU or agreement exists in your area.

 \square Yes \rightarrow Provide the MOU or agreement as part of your supporting documentation. Continue to Question 4.

 \square No \rightarrow Continue to Question 5.

4. Does your MOU or working agreement exclude your project from further review?

☐Yes → Based on the response, the review is in compliance with this section. Continue to the Worksheet Summary below. Provide documentation used to make your determination and document where your project fits within the MOU or agreement.

 \square No \rightarrow Continue to Question 5.

⁶ A sole source aquifer is defined as an aquifer that supplies at least 50 percent of the drinking water consumed in the area overlying the aquifer. This includes streamflow source areas, which are upstream areas of losing streams that flow into the recharge area.

Will the proposed project contaminate the aquifer and create a significant hazard to public health?				
information streamflow at the prop EPA office	th your Regional EPA Office. Your consultation request should include detailed a about your proposed project and its relationship to the aquifer and associated source area. EPA will also want to know about water, storm water and waste water osed project. Follow your MOU or working agreement or contact your Regional a for specific information you may need to provide. EPA may request additional a if impacts to the aquifer are questionable after this information is submitted for			
□No →	Based on the response, the review is in compliance with this section. Continue to the Worksheet Summary below. Provide your correspondence with the EPA and all documents used to make your determination.			
□Yes →	Work with EPA to develop mitigation measures. If mitigation measures are approved, attach correspondence with EPA and include the mitigation measures in your environmental review documents and project contracts. If EPA determines that the project continues to pose a significant risk to the aquifer, federal financial assistance must be denied. Continue to Question 6.			
must be a	o continue with the project, any threat must be mitigated, and all mitigation pproved by the EPA. Explain in detail the proposed measures that can be ted to mitigate for the impact or effect, including the timeline for tation.			
→	Continue to the Worksheet Summary below. Provide documentation of the consultation (including the Managing Agency's concurrence) and any other documentation used to make your determination.			

Worksheet Summary

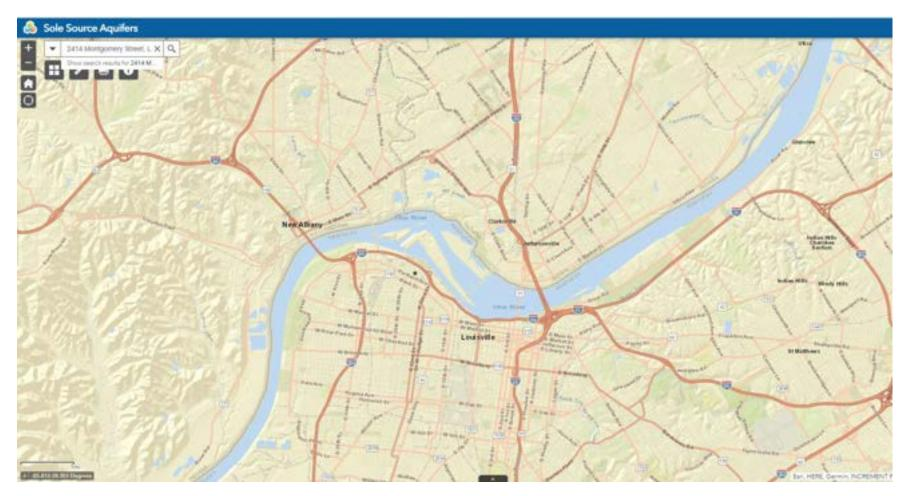
Compliance Determination

Provide a clear description of your determination and a synopsis of the information that it was based on, such as:

- Map panel numbers and dates
- Names of all consulted parties and relevant consultation dates
- Names of plans or reports and relevant page numbers
- Any additional requirements specific to your region

The project site is not located on a sole-source aquifer. See attached map, generated from the Environmental Protection Agency sole-source aquifer mapping tool.

Are formal compliance steps or mitigation required?	
☐ Yes	
⊠ No	



Source: EPA Sole Source Aquifer Map, 2023

Wetlands (CEST and EA)

General requirements	Legislation	Regulation	
Executive Order 11990 discourages that direct or	Executive Order	24 CFR 55.20 can	
indirect support of new construction impacting	11990	be used for	
wetlands wherever there is a practicable		general guidance	
alternative. The Fish and Wildlife Service's		regarding the 8	
National Wetlands Inventory can be used as a		Step Process.	
primary screening tool, but observed or known			
wetlands not indicated on NWI maps must also			
be processed. Off-site impacts that result in			
draining, impounding, or destroying wetlands			
must also be processed.			
References			
https://www.hudexchange.info/environmental-review/wetlands-protection			

1. Does this project involve new construction as defined in Executive Order 11990, expansion of a building's footprint, or ground disturbance?

The term "new construction" shall include draining, dredging, channelizing, filling, diking, impounding, and related activities and any structures or facilities begun or authorized after the effective date of the Order.

- \square No \rightarrow Based on the response, the review is in compliance with this section. Continue to the Worksheet Summary below.
- \boxtimes Yes \rightarrow Continue to Question 2.

2. Will the new construction or other ground disturbance impact an on- or off-site wetland?

The term "wetlands" means those areas that are inundated by surface or ground water with a frequency sufficient to support, and under normal circumstances does or would support, a prevalence of vegetative or aquatic life that requires saturated or seasonally saturated soil conditions for growth and reproduction. Wetlands generally include swamps, marshes, bogs, and similar areas such as sloughs, potholes, wet meadows, river overflows, mud flats, and natural ponds. Wetlands under E.O. 11990 include isolated and non-jurisdictional wetlands.

- ⊠ No, a wetland will not be impacted in terms of E.O. 11990's definition of new construction.
 - → Based on the response, the review is in compliance with this section. Continue to the Worksheet Summary below. Provide a map or any other relevant documentation to explain your determination.

Yes, there is a wetland th	at be impacted in t	terms of E.O.	11990's definiti	on of new
construction.				

àYou must determine that there are no practicable alternatives to wetlands development by completing the 8-Step Process.

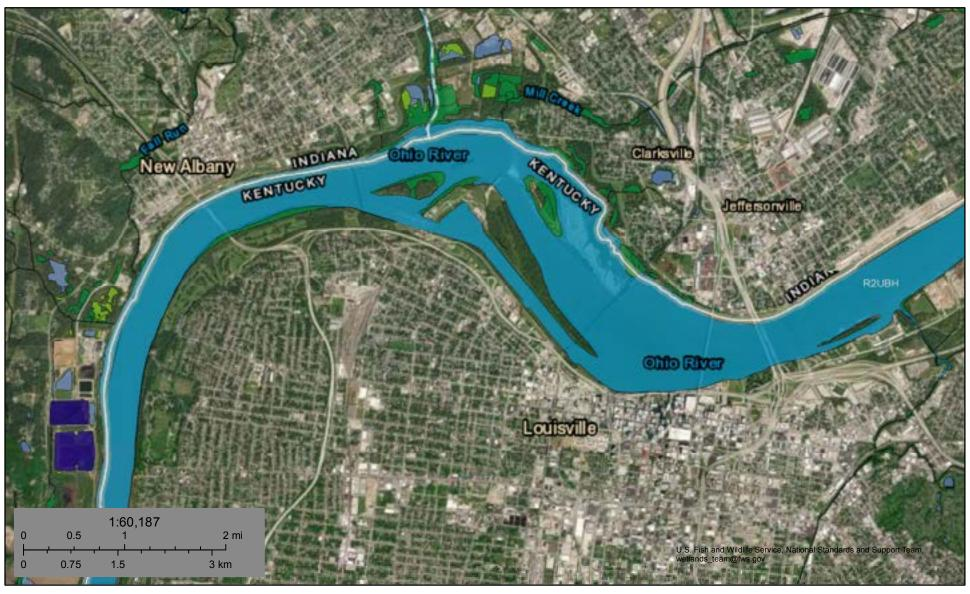
Provide a completed 8-Step Process as well as all documents used to make your determination, including a map. Be sure to include the early public notice and the final notice with your documentation.

Continue to Question 3.

⊠ No

	For the project to be brought into compliance with this section, all adverse impacts must be mitigated. Explain in detail the exact measures that must be implemented to mitigate for the impact or effect, including the timeline for implementation.
	Which of the following mitigation actions have been or will be taken? Select all that
	apply:
	 ☐ Permeable surfaces ☐ Natural landscape enhancements that maintain or restore natural hydrology through infiltration
	☐ Native plant species
	☐ Bioswales
	☐ Evapotranspiration
	☐ Stormwater capture and reuse
	☐ Green or vegetative roofs with drainage provisions
	☐ Natural Resources Conservation Service conservation easements
	☐ Compensatory mitigation
	heet Summary
_	iance Determination
	a clear description of your determination and a synopsis of the information that it was
	on, such as:
	Map panel numbers and dates
	Names of all consulted parties and relevant consultation dates
	Names of plans or reports and relevant page numbers
•	Any additional requirements specific to your region
	roject is not located in nor will it disrupt an existing wetland. See attached map from the sh and Wildlife Service National Wetlands Inventory.
US Fis	

New Dawning House Wetlands Inventory N



April 18, 2023

Wetlands

Estuarine and Marine Deepwater

Estuarine and Marine Wetland

Freshwater Emergent Wetland

Freshwater Forested/Shrub Wetland

Freshwater Pond

Lake

Riverine

Other

This map is for general reference only. The US Fish and Wildlife Service is not responsible for the accuracy or currentness of the base data shown on this map. All wetlands related data should be used in accordance with the layer metadata found on the Wetlands Mapper web site.

Wild and Scenic Rivers (CEST and EA)

General requirements	Legislation	Regulation
The Wild and Scenic Rivers Act	The Wild and Scenic Rivers	36 CFR Part 297
provides federal protection for	Act (16 U.S.C. 1271-1287),	
certain free-flowing, wild, scenic	particularly section 7(b) and	
and recreational rivers	(c) (16 U.S.C. 1278(b) and (c))	
designated as components or		
potential components of the		
National Wild and Scenic Rivers		
System (NWSRS) from the effects		
of construction or development.		
References		
https://www.hudexchange.info/environmental-review/wild-and-scenic-rivers		

1. Is your project within proximity of a NWSRS river as defined below?

Wild & Scenic Rivers: These rivers or river segments have been designated by Congress or by states (with the concurrence of the Secretary of the Interior) as wild, scenic, or recreational Study Rivers: These rivers or river segments are being studied as a potential component of the Wild & Scenic River system.

<u>Nationwide Rivers Inventory (NRI):</u> The National Park Service has compiled and maintains the NRI, a register of river segments that potentially qualify as national wild, scenic, or recreational river areas

⊠ No

- → Based on the response, the review is in compliance with this section. Continue to the Worksheet Summary below. Provide documentation used to make your determination, such as a map identifying the project site and its surrounding area or a list of rivers in your region in the Screen Summary at the conclusion of this screen.
- ☐ Yes, the project is in proximity of a Nationwide Rivers Inventory (NRI) River.
- \rightarrow Continue to Question 2.

2. Could the project do any of the following?

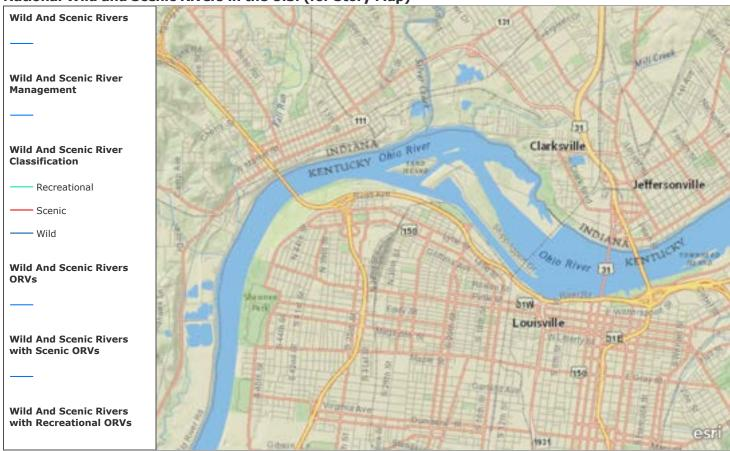
- Have a direct and adverse effect within Wild and Scenic River Boundaries,
- Invade the area or unreasonably diminish the river outside Wild and Scenic River Boundaries, or
- Have an adverse effect on the natural, cultural, and/or recreational values of a NRI segment.

Consultation with the appropriate federal/state/local/tribal Managing Agency(s) is required, pursuant to Section 7 of the Act, to determine if the proposed project may have an adverse

effect on a Wild & Scenic River or a Study River and, if so, to determine the appropriate avoidance or mitigation measures. Note: Concurrence may be assumed if the Managing Agency does not respond within 30 days; however, you are still obligated to avoid or mitigate adverse effects on the rivers identified in the NWSRS □ No, the Managing Agency has concurred that the proposed project will not alter, directly, or indirectly, any of the characteristics that qualifies or potentially qualifies the river for inclusion in the NWSRS. → Based on the response, the review is in compliance with this section. Continue to the Worksheet Summary below. Provide documentation of the consultation (including the Managing Agency's concurrence) and any other documentation used to make your determination. Yes, the Managing Agency was consulted and the proposed project may alter, directly, or indirectly, any of the characteristics that qualifies or potentially qualifies the river for inclusion in the NWSRS. → Continue to Question 3. 3. For the project to be brought into compliance with this section, all adverse impacts must be mitigated. Explain in detail the proposed measures that must be implemented to mitigate for the impact or effect, including the timeline for implementation. → Continue to the Worksheet Summary below. Provide documentation of the consultation (including the Managing Agency's concurrence) and any other documentation used to make your determination. Worksheet Summarv **Compliance Determination** Provide a clear description of your determination and a synopsis of the information that it was based on, such as: Map panel numbers and dates Names of all consulted parties and relevant consultation dates • Names of plans or reports and relevant page numbers • Any additional requirements specific to your region The project site is not within proximity of a National Wild and Scenic River. See attached amp from the Nationwide Rivers Inventory. Are formal compliance steps or mitigation required? \square Yes

⊠ No

National Wild and Scenic Rivers in the U.S. (for Story Map)



Copyright:(c) 2014 Esri | Esri, HERE, Garmin, USGS | Earthstar Geographics | Esri, HERE, Garmin, USGS | Esri Data and Maps 2011 | Esri | Sources: Esri, Garmin, USGS, NPS | National Geographic, Esri, Garmin, HERE, UNEP-WCMC, USGS, NASA, ESA, METI, NRCAN, GEBCO, NOAA, increment P Corp.

Wild and Scenic Rivers in the United States, derived from high resolution NHD (1:24,000-scale or better; USGS).

1mi

Environmental Justice (CEST and EA)

General requirements	Legislation	Regulation	
Determine if the project	Executive Order 12898		
creates adverse environmental			
impacts upon a low-income or			
minority community. If it			
does, engage the community			
in meaningful participation			
about mitigating the impacts			
or move the project.			
References			
https://www.hudexchange.info/environmental-review/environmental-justice			

HUD strongly encourages starting the Environmental Justice analysis only after all other laws and authorities, including Environmental Assessment factors if necessary, have been completed.

1.	Were any adverse environmental impacts identified in any other compliance review portion of this project's total environmental review? ☐ Yes → Continue to Question 2.
	$oxtimes$ No $oldsymbol{ o}$ Based on the response, the review is in compliance with this section. Continue to the Worksheet Summary below.
2.	Were these adverse environmental impacts disproportionately high for low-income and/or minority communities? ☐ Yes
	Explain:
	→ Continue to Question 3. Provide any supporting documentation.
	□No
	Explain:

→ Continue to the Worksheet Summary and provide any supporting documentation.

56

	All adverse impacts should be mitigated. Explain in detail the proposed measures that must be implemented to mitigate for the impact or effect, including the timeline for
	implementation.
	☐ Mitigation as follows will be implemented:
	→ Continue to Question 4.
	□ No mitigation is necessary.
	Explain why mitigation will not be made here:
	→ Continue to Question 4.
	Describe how the affected low-income or minority community was engaged or meaningfully involved in the decision on what mitigation actions, if any, will be taken.
l	

Worksheet Summary

Compliance Determination

Provide a clear description of your determination and a synopsis of the information that it was based on, such as:

- Map panel numbers and dates
- Names of all consulted parties and relevant consultation dates
- Names of plans or reports and relevant page numbers
- Any additional requirements specific to your region

No comments that have an effect were recorded. No issues occurred.	

Are formal com	pliance steps or m	itigation require	d?	
☐ Yes				
⊠ No				